

LAND USE PRE-APPLICATION CONFERENCE

Thursday, May 17, 2018

City Hall 22500 Salamo Road

Willamette Conference Room

11:00 am Proposed annexation and zone change

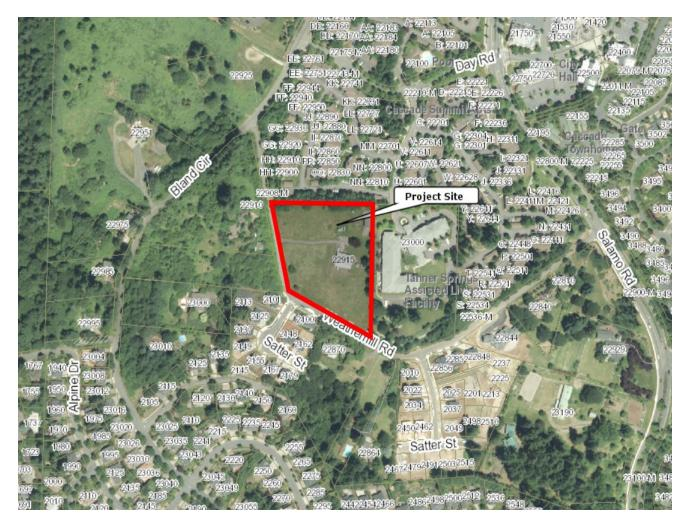
Applicant: Geoff Forner, Sequoia Heights Capital Partners

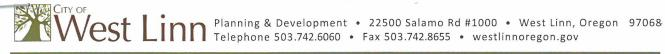
Subject Property Address: 22915 Weatherhill Road

Neighborhood Assn: Savanna Oaks

Planner: Peter Spir

Project #: PA-18-15



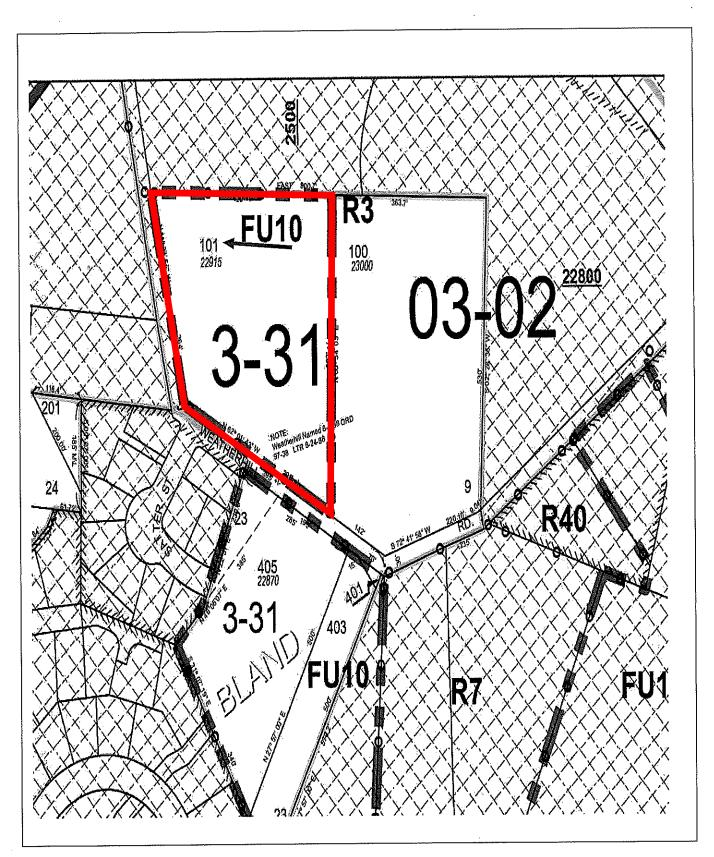


PRE-APPLICATION CONFERENCE

THIS SECTION FOR STAFF COMPLETION		
CONFERENCE DATE: TI	ME: PROJECT #: 0.0	
5-17-18	11:00 am PA-18-15	
STAFF CONTACT:	FEE: 4, 000 -	
para opri		
Pre-application conferences occur on th	ne first and third Thursdays of each month. In order to	
be scheduled for a conference, this form	n including property owner's signature, the pre-	
application fee, and accompanying mate	erials must be submitted at least 15 days in advance of	
the conference date. Twenty-four hour notice is required to reschedule.		
Address of Subject Property (or map/tax lot	TAX LOT ZIE35B	
Brief Description of Proposal: ANNEXATION OF APPROX. 4 ACRE PARCEC INTO COTY OF WEST LINN W/ REQUESTED ZONING-		
		OF R3.
	1	
Applicant's Name: GEOFF FOR	VER	
Mailing Address: 101 STH AU	NE #300 SAN RAFAEL, CA 9490	
Phone No: $(4/5) + 56 - 0600$	Email Address: GFORNER @ MONAHAN PAC	
Please attach additional materials relati	ing to your proposal including a site plan on paper up	
to 11 x 17 inches in size depicting the fo	ollowing items:	
North arrow	Access to and from the site, if applicable	
Scale	Location of existing trees, highly recommend a	
Property dimensions	tree survey	
Streets abutting the property	Location of creeks and/or wetlands, highly	
Conceptual layout, design and/or	Location of creeks and/or wetlands, highly recommend a wetland delineation	
 Conceptual layout, design and/or building elevations 		
Conceptual layout, design and/or	recommend a wetland delineation	
 Conceptual layout, design and/or building elevations 	recommend a wetland delineation	
 Conceptual layout, design and/or building elevations Easements (access, utility, all others) 	recommend a wetland delineation	
 Conceptual layout, design and/or building elevations Easements (access, utility, all others) 	recommend a wetland delineationLocation of existing utilities (water, sewer, etc.)	
 Conceptual layout, design and/or building elevations Easements (access, utility, all others) 	recommend a wetland delineationLocation of existing utilities (water, sewer, etc.)	
 Conceptual layout, design and/or building elevations Easements (access, utility, all others) 	recommend a wetland delineationLocation of existing utilities (water, sewer, etc.)	
 Conceptual layout, design and/or building elevations Easements (access, utility, all others) Please list any questions or issues that you r 	recommend a wetland delineation Location of existing utilities (water, sewer, etc.) may have for city staff regarding your proposal:	
 Conceptual layout, design and/or building elevations Easements (access, utility, all others) Please list any questions or issues that your By my signature below, I grant city staff 	recommend a wetland delineation Location of existing utilities (water, sewer, etc.) may have for city staff regarding your proposal: f <u>right of entry</u> onto the subject property in order to	
 Conceptual layout, design and/or building elevations Easements (access, utility, all others) Please list any questions or issues that you r 	recommend a wetland delineation Location of existing utilities (water, sewer, etc.) may have for city staff regarding your proposal: f <u>right of entry</u> onto the subject property in order to	
 Conceptual layout, design and/or building elevations Easements (access, utility, all others) Please list any questions or issues that your By my signature below, I grant city staff 	recommend a wetland delineation Location of existing utilities (water, sewer, etc.) may have for city staff regarding your proposal: f <u>right of entry</u> onto the subject property in order to	

Property owner's printed name and mailing address (if different from above)





THIS MAP IS MADE SOLELY FOR THE PURPOSE OF ASSISTING IN LOCATING SAID PREMISES, AND THE COMPANY ASSUMES NO LIABILITY FOR VARIATIONS. IF ANY, IN DIMENSIONS, AREAS, AND LOCATIONS AS CERTAINED BY ACTUAL SURVEY.