


## Legend



Possible Wetlands, DSL 2005

Study Area Boundary

Taxlot Base, West Linn GIS 2006 Parks, Open Space, & Natural Areas

Includes some areas of other misc. city property ("City" type classification). See Parks, Open Space, & Natural Areas Map

#### Map Labels

BE-01 Wetland ID code et98-0002 DSL Delineation Numbers PW Possible Wetland

Wetlands shown on this map we approved by the Division of State Lands (DSL) in January 2005

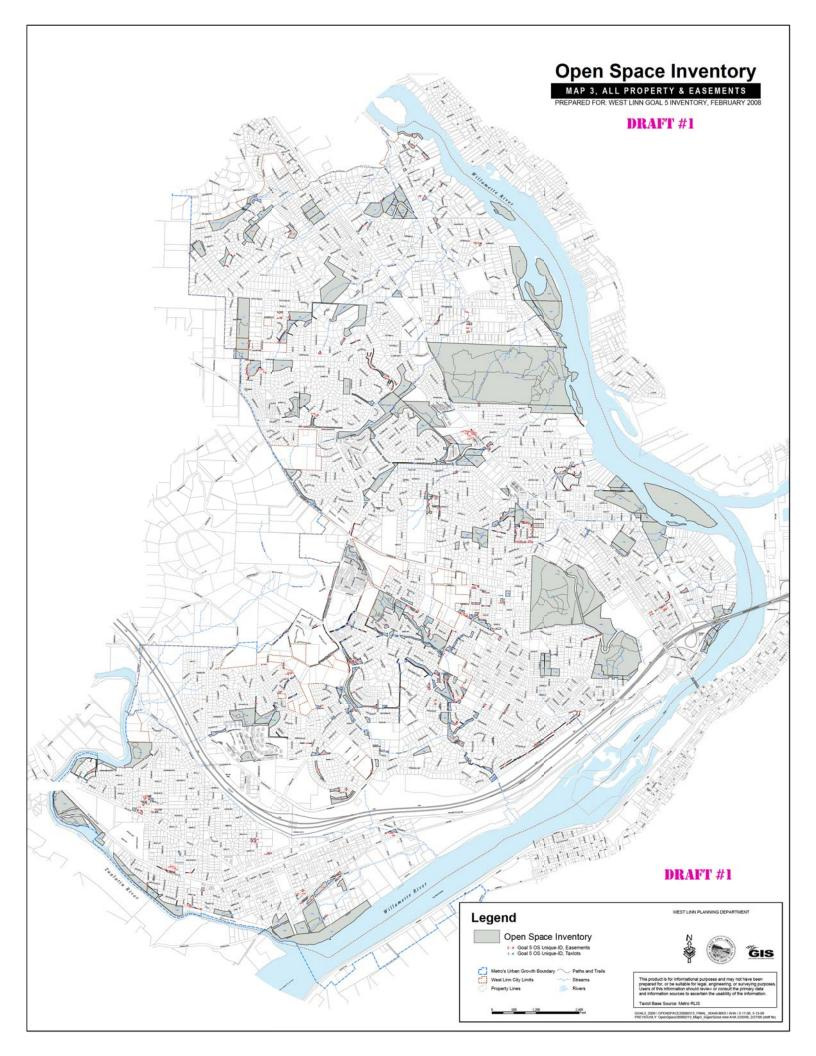


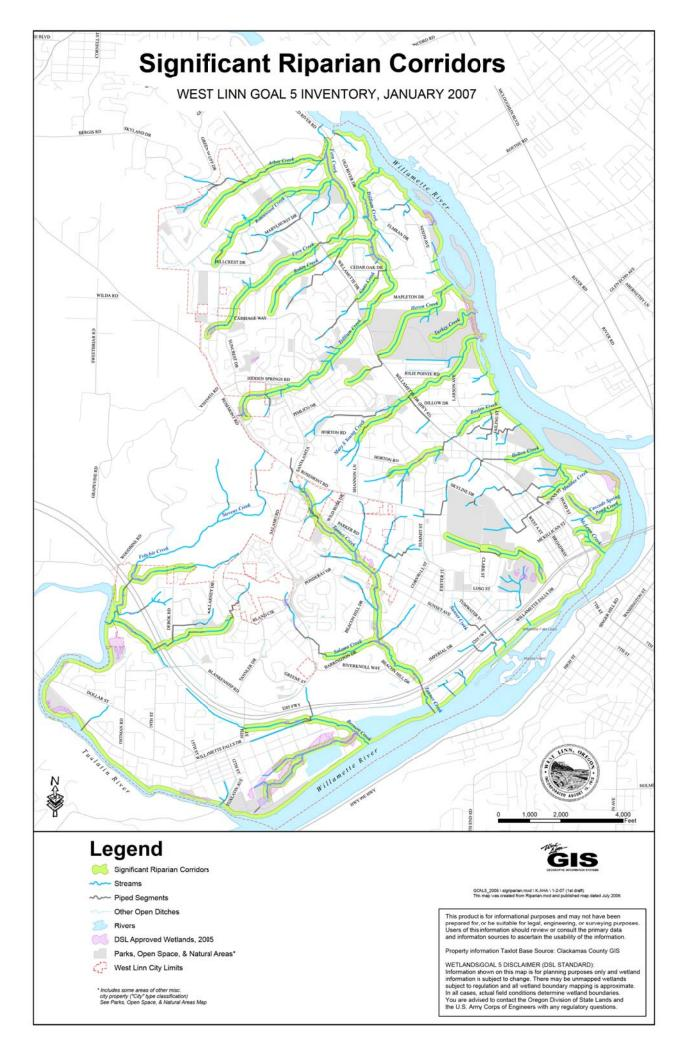




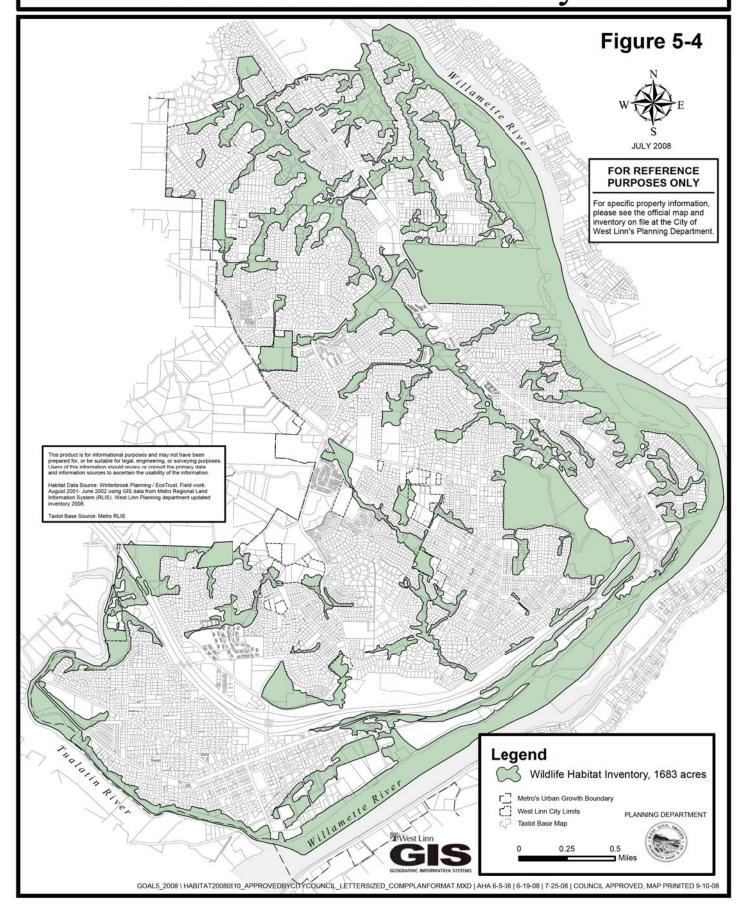
rty information Taxlot Base Source: Clackamas County GIS

WETLANDS/GOAL 5 DISCLAIMER (DSL STANDARD): Information shown on this map is for planning purposes only and wetland information is subject to change. There may be unmapped wetlands subject to regulation and all wetland boundary mapping is approximate. In all cases, actual field conditions determine wetland boundaries. You are advised to contact the Oregon Division of State Lands and the U.S. Army Corps of Engineers with any regulatory questions.





# GOAL 5: OPEN SPACES, SCENIC & HISTORIC AREAS, AND NATURAL RESOURCES Wildlife Habitat Inventory

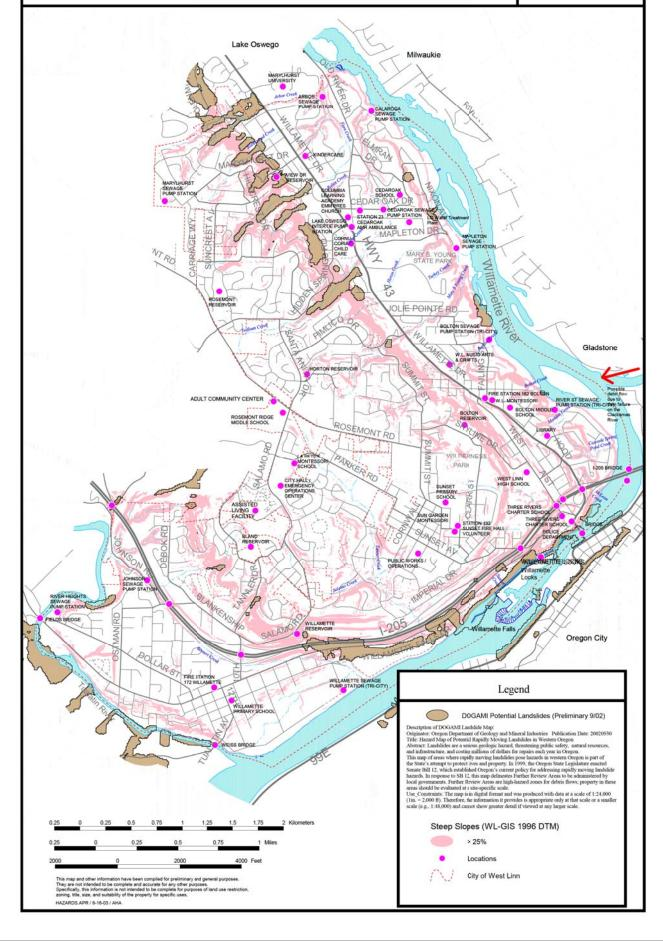




### WEST LINN NATURAL HAZARDS MITIGATION PLAN

# Potential Landslides





# W E

## WEST LINN NATURAL HAZARDS MITIGATION PLAN

# Earthquake Hazards



