PROPOSED AMENDMENTS

TO PLANNED UNIT DEVELOPMENTS, FLAG LOTS, AND OTHER ALTERNATIVE DEVELOPMENT TYPES, REPEALING AND REPLACING COMMUNITY DEVELOPMENT CODE CHAPTER 24, REPEALING AND RELOCATING CHAPTERS 34, 36, 37, AND 43, ADDING A NEW CHAPTER 17 AND AMENDING CHAPTERS 2, 8, 9, 10, 11, 12, 13, 14, 15, 18, 19, 21, 22, 23, 28, 55, 59 AND 85.

DISCUSSION DRAFT

June 2014

Plain text =	Notes: existing regulation (except for Chapter 24, which is repealed and replaced)
Strike through = Underline = Italic =	proposed deletion to existing regulations proposed addition to existing regulations staff comment

Proposed Amendment	Page
Planned Unit Development	1
Flag Lots	
Chapter 17	
Cluster Development	
Cottage Housing	16
Zero Lot Line Development	19
Related Provisions	

PLANNED UNIT DEVELOPMENT

(**Overview:** Staff and the Task Force developed a "repeal and replace" Planned Unit Development Chapter. The existing chapter requires property owners with constrained natural resource lands to develop as a PUD. It also enables properties without constraints to develop as a PUD, if they choose.

Generally, the PUD chapter allows for greater flexibility in lot size, lot coverage, and FAR. In addition, it allows for the mixing of housing types beyond what is typically allowed in a traditional subdivision, ex. attached or MF housing would be permitted in a PUD, subject to the requirements in this chapter. Other changes include the rate of density transfer and the proposed density bonuses. The draft developed by the Task Force did not include density bonuses; however, staff recommends them with some modifications from what is in the existing chapter.

Sections:

24.010 PURPOSES

24.020 APPLICABILITY AND APPROVAL PROCESS

24.030 EXPIRATION OF APPROVAL

24.040 SUBMITTAL REQUIREMENTS

24.050 PERMITTED USES

24.060 APPROVAL CRITERIA

24.070 DEVELOPMENT STANDARDS

24.010 PURPOSES

The purposes of the Planned Unit Development (PUD) overlay are to:

- A. Provide a regulatory framework that can be applied voluntarily to encourage superior, cohesive planned developments by allowing greater creativity in site design than afforded by the zoning and subdivision standards of the CDC;
- B. Utilize flexibility in site design, placement of buildings, and use of open spaces to optimize the potential of the site while preserving, to the greatest extent possible and consistent with the applicable regulations, the existing natural and topographic features and amenities.
- C. Produce development that is compatible and consistent with neighboring development in terms of architecture, massing, and scale.
- D. Allow a mixture of housing types within the established density range for the zoning district; and
- E. Promote sustainable development through the use of green building technologies, pedestrian friendly streets, low impact development practices and, as appropriate, measures that reduce vehicle miles traveled.

24.020 APPLICABILITY AND APPROVAL PROCESS

- A. A PUD may be requested in one or more residential zoning districts (R-40 R-2.1) and the Willamette Neighborhood Mixed Use Transitional Zone.
- B. The application shall be processed as provided by CDC Chapter 99, Procedures for Decision-Making.

24.030 EXPIRATION OF APPROVAL

If the final plat has not been recorded with the County within three years from the date of approval of the development plan, or within five years in the case of a phased development (see Section 99.125), the application shall be null and void.

24.040 SUBMITTAL REQUIREMENTS

In addition to the submittal requirements and responses to the approval criteria for all other concurrent land use applications under review, the submittal for a PUD shall include the following:

- A. Narrative describing the proposed development and specifying how it satisfies each of the approval criteria in CDC 24.060;
- B. Narrative, table, and map showing how the proposed uses and densities will be distributed within the project site;
- C. If applicable, tables and maps indicating location, acreage, and type of all:

- 1. Flood management areas regulated by Chapter 27;
- 2. Willamette and Tualatin River protection areas regulated by Chapter 28;
- 3. Water resource areas regulated by Chapter 32;
- 4. potentially severe landslide hazard areas;
- 5. slopes greater than 25%;
- 6. trees and documents required per the Tree Technical Manual; or
- 7. cultural or historic resources.
- D. If applicable, covenants proposed to address the approval criteria;
- E. If applicable, a PUD phasing plan that:
 - 1. delineates the extent of development proposed for each phase;
 - 2. includes a schedule of required public improvements and proposed community facilities for each phase of the development; and
 - 3. meets the applicable provisions of this chapter and CDC 99.125; and
- F. Any additional information required by the Community Development Director pursuant to CDC 99.035(A).

24.050 PERMITTED USES

The permitted, accessory and conditional uses, and uses permitted under prescribed conditions in a PUD shall be the same as the underlying district. In addition, the following uses are permitted in all PUDs:

- A. Duplexes, attached housing and multiple-family housing, including cluster development, cottage housing and zero lot line development;
- B. Community buildings scaled to serve the needs of the residents of the development;
- C. Indoor recreation facilities, athletic clubs, fitness centers, racquetball courts, swimming pools, tennis courts, or similar uses scaled to serve the needs of the development;
- D. Outdoor recreation facilities, golf course, swimming pools, tennis courts, or similar use; and
- E. Recreation vehicle storage areas.

24.060 APPROVAL CRITERIA

PUDs must comply with the following standards:

- A. <u>Compatibility</u>. The PUD shall be developed so it achieves compatibility with abutting development in terms of architectural character, massing, and scale. In addition, the development must include at least one of the following:
 - 1. <u>Community facilities.</u> Provision of community facilities beyond what the City requires without a PUD. Community facilities may be located on or off-site. For phased PUDs, the proposed benefits required by this section shall be commensurate with the level of development for each phase, as determined by the approval authority. The community benefit shall be provided either concurrent with, or prior to, the development of each phase.
 - a. <u>Types of community facilities.</u> Examples of community facilities include, but are not limited to:
 - 1) Parks or open spaces, recreational facilities such as tennis courts, active play areas and swimming pools;

- 2) Infrastructure improvements that provide benefits for residents of West Linn, including storm water, utility, or other facilities; and
- 3) Transit facilities, bicycle/pedestrian pathway systems or other transportation improvements.
- b. <u>Ownership.</u> The proposed facilities may be publicly or privately owned in accordance with the following requirements:
 - 1) If a facility is to be privately owned, the City must find that acceptable terms for the ongoing maintenance of the facility have been provided.
 - 2) If a facility is to be publicly owned, any facilities that are to be dedicated to the City must serve the public and be acceptable to the City.
- 2. <u>Natural, cultural or historical resources.</u> The proposed PUD preserves, enhances or rehabilitates natural, cultural or historical features of the subject property beyond what the City requires without a PUD. Examples of these resources include, but are not limited to:
 - a. Significant natural areas, publically accessible views, and wildlife habitats or corridors; and
 - b. Historical and cultural features.
- B. <u>Site design</u>. The proposed PUD provides a superior site design with elements that exceed what the City requires without a PUD. Examples of elements that represent superior site design include, but are not limited to, site designs that provide:
 - 1. Internal pedestrian, bicycle, or vehicular circulation paths or patterns that exceed city requirements;
 - 2. Location and/or screening of parking facilities, and
 - 3. High quality and/or extensive landscaping, buffering, and/or screening.
- C. <u>Architectural design</u>. The proposed PUD provides superior architectural features that exceed what the City requires without a PUD. Examples of elements that represent superior architectural design include, but are not limited to:
 - 1. High quality materials, finishes and textures;
 - 2. For single family attached or multi-family housing, facades that include horizontal and vertical variations in the building silhouette that are consistent with single family housing;
 - 3. Contextual design in terms of building orientation, placement, articulation, scale and roof form; and
 - 4. Compatibility with the neighboring development's architecture, massing, and scale.
- D. <u>Sustainable design</u>. The proposed PUD includes sustainable design features or methods that exceed what the City requires without a PUD. Examples of sustainable design features or methods include, but are not limited to:
 - 1. Siting and orientation of buildings, windows, and/or landscaping to take advantage of solar, shade, and wind impacts;
 - 2. Onsite generation of renewable energy for heating and/or cooling such as passive or active solar, wind, or biomass;
 - 3. Transportation demand management strategies or transportation management systems;
 - 4. Minimal use of impervious surface area and materials;
 - 5. Use of green streets or low impact development, including, but not limited to, street side planters, swales, rain gardens, native vegetation, or permeable pavement, when acceptable to the City; and

- 6. LEED or similar certification.
- E. <u>Transitions and buffers</u>. Transitions or buffers between the site and adjacent properties shall be provided as follows:
 - Active recreational facilities, such as hard surface athletic courts or swimming pools, and
 recreational vehicle storage areas shall be located internal to the development where possible.
 Upon demonstration by the applicant that this is not possible, such facilities located along the
 perimeter of the development shall be buffered and/or screened to minimize adverse impact to
 neighbors.
 - 2. When more than two attached housing units (e.g., a triplex) are proposed adjacent to and visible from existing dwellings within 120 feet or directly across the street and visible from an existing single-family dwelling, the multifamily structures shall include architectural design elements, such as building modulation and roof styles, that mimic those of single family dwellings.
 - 3. All parking and access serving multi-family units shall be set back a minimum of 20 feet from the abutting property line, unless the approval authority, based upon the City Engineer or Community Development Director's recommendation, approves a smaller setback or joint access between adjoining properties.
 - 4. Other transition proposed by the applicant that meets the intent of this Subsection (E).

24.070 DEVELOPMENT STANDARDS

A. Applicable Zone Exceptions.

The provisions of the applicable zoning district apply, except as follows:

- 1. The floor area ratio and lot coverage requirements of the underlying zone may be applied to the total project area, exclusive of right-of-way/private streets, rather than on a lot by lot basis;
- 2. Lot size, yards, and lot dimensions may be modified; and
- 3. Lots along the perimeter of a PUD that abut existing single family homes shall not be reduced to less than 75% of the minimum lot size of the underlying zone and shall contain single family homes.
- B. Open space. PUDs that contain multi-family units, 10 or more duplexes or single-family attached dwellings on lots under 4,000 square feet shall comply with the requirements of CDC 55.100(F).
- C. <u>Density Transfer.</u> Density transfers shall be based on the minimum lot size in the applicable zoning district and at the following rates:
 - 1. Density may be transferred at a rate of up to 50% from lands where development is not allowed by the following:
 - a. Chapter 27, Flood Management Areas;
 - b. Chapter 28, Willamette and Tualatin River Protection;
 - c. Chapter 32, Water Resource Area Protection; or
 - d. potentially severe landslide hazard areas and slopes greater than 50%.
 - 2. Density may be transferred at a rate of up to 100% from land with the following characteristics
 - a. Heritage Trees and significant trees, consistent with Section 55.100(b), or
 - b. slopes between 25-50%.
 - 3. <u>Density Calculation</u>. The total number of dwelling units shall be calculated as follows:
 - a. Subtract the square footage of the natural resource area from the total square footage of the property. Property size Natural Resource Area = Remaining Area.

- b. Multiply the square footage of the natural resource area by .5. Natural Resource Area x .5 = Additional Area for Development.
- c. Add the result from Subsections (a) and (b) above. Remaining Area + Additional Area for Development = Total Development Area.
- d. Divide the total development area by the minimum lot size in the zoning district for the housing type proposed. If not an even number, this number shall be rounded down to the nearest whole number.

Example: Density Calculation

Zone: R-7

Property size: 90,000 sq. ft.

Natural resource area: 25,000 sq. ft.

Additional area for development: 12,500 sq. ft.

Remaining area: 65,000 sq. ft.

Total development area: 65,000 + 12,500 = 77,500 sq. ft.Number of units: 77,500/7,000 = 11.07, 11 units

- 4. A tentative subdivision plan or partition approved under Subsection 17.030(A) shall contain the natural resource area in a separate tract that is permanently restricted from future development, consistent with applicable provisions of the CDC. This restriction shall be provided on the final plat and the area shall be preserved by common ownership of the development, in a manner approved by the City Attorney prior to recording; or, if acceptable to the City, the tract may be dedicated to the City.
- D. <u>Density Bonus.</u> Density bonuses, using the minimum lot size in the underlying zone, may be given for the categories below. The cumulative density bonus from all of the provisions below shall not exceed 40%.
 - 1. <u>Affordable housing.</u> Affordable housing units may receive a density bonus of up to 30% when the dwellings are part of a Federal, State, or local housing program, at least 20% of the dwellings are available for populations with household incomes that are up to 80 percent of the area median family income, and their affordability is guaranteed.
 - (**Staff comment**: 80% of the area median income in the Portland area is currently \$38,850 for a single person household and \$55,500 for a four person family. The median income for a family of four is \$68,000. ORS 197.309 prevents cities from establishing inclusionary zoning, but does not prohibit cities from enacting voluntary regulations, density bonuses, or other policies to increase the supply of these units.)
 - 2. Additional open space land. The dedication of additional natural resource areas beyond what is required under the approval criteria, including trails, paths, significant trees, stands of trees, and trailheads may result in a density bonus up to 5% per ½ acre, with a maximum density bonus under this provision of up to 20%.
 - 3. <u>Parks.</u> The dedication of improved site area that is accepted by the City, consistent with the Parks, Recreation, and Open Space Master Plan, or another public agency, as usable, accessible park land,

may result in a density bonus of 5% per ½ acre, with a maximum density bonus under this provision of up to 30%.

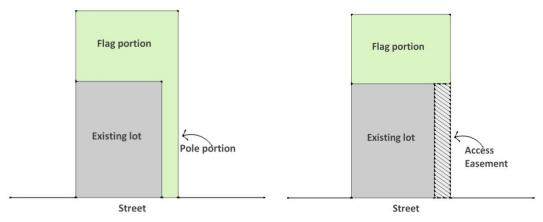
Flag Lots

(Overview: The proposal is to replace the existing flag lot definition and flag lot standards found in Chapter 85. Flag lots can provide additional housing opportunities, promote the efficient use of residential land and ensure the protection of property rights However, flag lots can diminish the privacy and livability of adjoining residences. The proposed standards in this section provide options for additional restrictions on flag lot development in order to protect the privacy of the abutting adjacent residences, minimize any disruption to the character of the neighborhood, and be consistent with the Transportation System Plan. Mid-block lanes are recommended as a tool for infill development in large lots in the ODOT TGM program Infill and Redevelopment Code Handbook, http://www.oregon.gov/LCD/docs/publications/infilldevcode.pdf)

Chapter 2 - Definitions 02.030 SPECIFIC WORDS AND TERMS

Flag lot. A lot complying with all other provisions of the Community Development Code which does not meet the minimum street frontage requirement of 35 feet, and which gains access to the public right of way via an access strip no less than 15 feet in width.

Flag Lot. A lot located partially behind another lot with street frontage less than the minimum required under this code and where access is provided to the rear lot via a narrow "flag pole" or access easement that contains a driveway. There are two distinct parts of a flag lot; the "flag" which comprises the actual building site located behind another lot, and the "pole" which provides access from the street to the flag. The existing lot is considered the "parent lot".

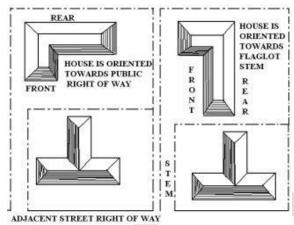


to the flag.

Figure __: Flag lot that utilizes a pole attached Figure __: Flag lot that utilizes an access easement. Both lots must meet the minimum requirements for lot size.

(Staff comment: Staff is not proposing changes to the following, but is including it for reference.)

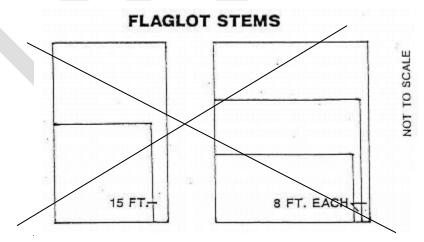
<u>Yard, front</u>. A yard between side lot lines and measured horizontally at right angles to the front lot line from the lot line to the nearest point of the building. In the case of flag lots, the front yard may either face an adjacent street right-of-way or the access driveway along the flag lot stem. The front of the house or dwelling faces the front yard. (See Figure B.)



Chapter 85, General Provisions

85.200 APPROVAL CRITERIA

- B. Blocks and lots.
- 7. Flag lots. Flag lots can be created where it can be shown that no other reasonable street access is possible to achieve the requested land division. A single flag lot shall have a minimum street frontage of 15 feet for its accessway. Where two to four flag lots share a common accessway, the minimum street frontage and accessway shall be eight feet in width per lot. Common accessways shall have mutual maintenance agreements and reciprocal access and utility easements. The following dimensional requirements shall apply to flag lots:



- a. Setbacks applicable to the underlying zone shall apply to the flag lot.
- b. Front yard setbacks may be based on the rear property line of the parcel which substantially separates the flag lot from the street from which the flag lot gains access. Alternately, the house and

- its front yard may be oriented in other directions so long as some measure of privacy is ensured, or it is part of a pattern of development, or it better fits the topography of the site.
- c. The lot size shall be calculated exclusive of the accessway; the access strip may not be counted towards the area requirements.
- d. The lot depth requirement contained elsewhere in this code shall be measured from the rear property line of the parcel which substantially separates the flag lot from the street from which the flag lot gains access.
- e. As per CDC 48.030, the accessway shall have a minimum paved width of 12 feet.
- f. If the use of a flag lot stem to access a lot is infeasible because of a lack of adequate existing road frontage, or location of existing structures, the proposed lot(s) may be accessed from the public street by an access easement of a minimum 15-foot width across intervening property.

7. Mid-block lanes and flag lots.

- a. When permitted. Mid-block lanes and flag lots are permitted, consistent with subsections 1) and 2) below, when there is adequate lot area to divide the property into two or more lots but not enough street frontage to meet the applicable minimum front lot line width:
 - 1) Mid-block lanes. When frontage onto a public street cannot be provided for new land divisions due to physical constraints, including, but not limited to, the existing parcel configuration, topographic constraints, or the location of existing dwellings, lots may receive access from mid-block lanes, as shown in Figure 2. Mid-block lanes shall be required, whenever practicable, as an alternative to approving flag lots. If possible, houses on mid-block lanes shall face the lane.
 - 2) Flag lots. Flag lots shall only be permitted when a public through street is not required to meet the connectivity standards of the TSP and a mid-block lane cannot be extended to serve future development (See Figure 2).
- b. Development Standards. Mid-block lanes and flag lots shall comply with CDC 48.030 and the following, as applicable:
 - 1) Width.
 - i. Mid-block lanes shall have:
 - A) A minimum paved width of 20 feet, or
 - B) The minimum width needed to provide adequate fire protection.
 - ii. Flag pole accesses shall have:
 - A) A minimum paved width of 12 feet and an overall minimum width of 15 feet, or
 - B) The minimum width needed to provide adequate fire protection.
 - 2) Area. Only the flag portion of the lot is included when calculating minimum lot area and lot depth.
 - 3) Access. Shared access easements along existing driveways shall be provided unless the location of existing residences or accessory structures prevents it. No more than two accessways shall be permitted within a distance equal to the average required minimum lot width for the underlying zone.
 - 4) Mid-block lane/accessway ownership and maintenance. Easements for private accessways and lanes shall be provided at the time of partition or subdivision.

- 5) Future street plans. Building placement and alignment of shared accessways shall be designed so that future street, lane, and accessway connections can be made when surrounding properties develop. If adjacent parcels can be partitioned or subdivided, an overall redevelopment concept showing street or lane connections through the adjacent property shall be completed.
- 6) Screening. A screen shall be placed between the flag portion of a lot and neighboring properties when the flag portion of a lot is within seven and one half feet of a residence. A screen shall be:
 - i. A landscaping strip that includes shrubs, trees, and groundcover that is at least five feet in width and a minimum height of six feet at maturity, or
 - ii. A fence, six feet in height or the maximum height allowed per CDC 44.020. The screening requirements shall not apply if fencing or landscaping is restricted due to natural resource constraints.

(Staff Comment: Tualatin Valley Fire and Rescue (TVF&R) states that when serving two or less dwelling units and accessory buildings, the driving surface may be reduced to 12 feet, although the unobstructed width shall be 20 feet.)

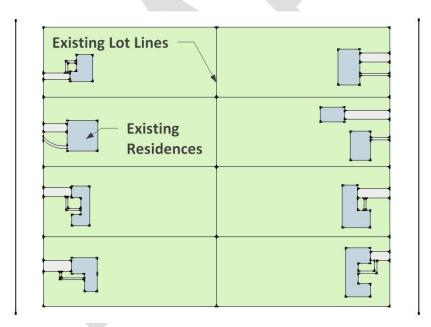


Figure 1: Mid-Block Lanes - Before Infill

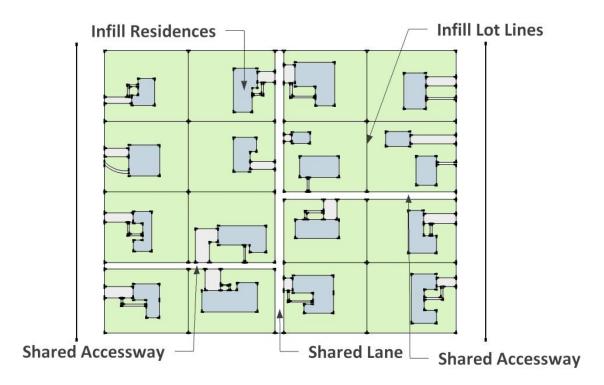


Figure 2: Mid-Block Lanes - After Infill

- 7) Orientation. New residences on flag lots shall face the access easement, unless restricted due to environmental constraints. If an access easement is not proposed, then the applicant shall use a line that is parallel to the projected extension of the access easement if the access easement continued through the property. The yard setback requirements and associated exceptions of the applicable zoning district apply, with the following exceptions:
 - (A) The front yard setback shall be at least 10 feet. The front yard shall be measured from the lot line that runs closest to, and parallel with the accessway. If no accessway is proposed, the applicant shall use the lot line that is parallel to the projected extension of the accessway if the accessway continued through the property.
 - (B) The yard setback between the face of the garage and the nearest edge of the access easement shall be at least 20 feet.
- 9) Addresses for all flag lot residences shall be posted where the access lane or driveway meets the public right-of-way.

(Staff Comment: In other circumstances, the front yard location shall be determined as described and detailed in "Yard, front." in Chapter 2, Definitions, which is included above.)

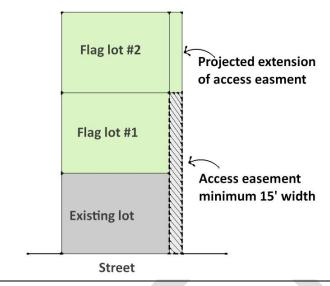


Figure 3: Multiple flag lots shall have a shared access easement

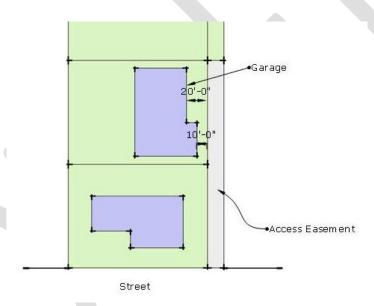


Figure 4: Flag lot front yard setback requirements

(Staff Comment: The following language is recommended based on the requirements of the Clackamas County Surveyor. The City's current requirement for direct frontage results in numerous lots with flags rather than a single access easement, which is preferred and required by the Surveyor.)

85.200 APPROVAL CRITERIA

A.

19. All lots in a subdivision <u>or created by a partition</u> shall have access to a public street <u>through direct</u> <u>frontage or an access easement</u>. <u>Lots created by partition may have access to a public street via an</u>

access easement pursuant to the <u>Easements shall comply with</u> the standards and limitations set forth for such accessways in Chapter 48 <u>of the</u> CDC.

(**Staff comment**: The following proposed new chapter would add regulations dealing with cluster development, cottage housing, zero lot line development and, as proposed, consolidate existing standards that are only applicable to residential uses. These include home occupations (from Chapter 37), and manufactured homes (from Chapter 36), accessory dwelling units (from Chapter 34), and side yard transitions (from Chapter 43).

Chapter 17 (New)

RESIDENTIAL DISTRICTS' USE STANDARDS

17.010 PURPOSE

- A. Allow for accessory uses that are customary and incidental to the primary use.
- B. Allow for accessory dwelling units in conjunction with a primary single-family dwelling to facilitate increased density and housing choices for residents.
- C. Allow for variation from development standards while maintaining or enhancing the overall character of existing neighborhoods.
- D. Provide opportunities for a variety of housing types and affordable housing.
- E. Provide for home occupations in residential zones as a means of providing convenient employment opportunities and decreasing auto dependence.
- F. Reduce the impact that new development may have on surrounding development.
- G. Allow for development that is sensitive to the environment, especially in areas with steep slopes, water resource areas, and other riparian habitats.
- H. Allow for the preservation of open and natural areas.

17.020 APPLICABILITY

This chapter applies to the following uses on residential lots, sites, and common areas in the R-40, R-20, R-15, R-10, R-7, R-5, R-4.5, R-3, and R-2.1 districts, the Willamette Neighborhood Mixed Use Transitional Zone, and to residential development and uses in other districts:

- A. Accessory dwelling units (to be moved from Chapter 34);
- B. Cluster development;
- C. Cottage housing;
- D. Home occupations (to be moved from Chapter 37);
- E. Manufactured homes (to be moved from Chapter 36);
- F. Single-family and duplex side yard transitions. (to be moved from Chapter 43)
- G. Additional yard requirements and exceptions (to be moved from Chapter 38); and
- H. Zero lot line development

17.030 STANDARDS

A. Accessory dwelling units

- **B.** Cluster development. This section provides for development while avoiding or minimizing impacts to natural resources on the site. A portion of the allowed residential density from the area to be conserved may be transferred to an unencumbered, or less impactful, portion of the site.
 - 1. Applicability.
 - a. A property may utilize these provisions if it has the following:
 - 1) Flood management areas regulated by Chapter 27;
 - 2) Willamette and Tualatin River protection areas regulated by Chapter 28;
 - 3) Water resource areas regulated by Chapter 32;
 - 4) potentially severe landslide hazard areas;
 - 5) slopes greater than 25%;
 - 6) Heritage Trees or significant trees; or
 - 7) Other natural, cultural or hazardous areas proposed by the applicant and determined to be significant and worthy of preservation.
 - b. A single lot is not eligible for land division under this subsection if the lot is completely encumbered by:
 - 1) Flood management areas regulated by Chapter 27;
 - 2) Willamette and Tualatin River protection areas regulated by Chapter 28;
 - 3) Water resource areas regulated by Chapter 32;
 - 4) potentially severe landslide hazard areas; or
 - 5) slopes greater than 50%.
 - 2. <u>Density Transfer.</u> Density transfers shall be based on the minimum lot size in the applicable zoning district. The allowed density for such areas may be transferred to a portion of the site unencumbered by natural resources.
 - a. Except as provided in Subsection (2)(b), density may be transferred at a rate of up to 50% from lands where development is not allowed by:
 - 1) Chapter 27, Flood Management Areas;
 - 2) Chapter 28, Willamette and Tualatin River Protection;
 - 3) Chapter 32, Water Resource Area Protection; and
 - 4) potentially severe landslide hazard areas and slopes greater than 50%.
 - b. Density may be transferred at a rate of up to 100% from land with the following characteristics:
 - 1) Heritage Trees and significant trees, consistent with Section 55.100(B), and
 - 2) Slopes between 25-50%.
 - 3. <u>Density Calculation</u>. The total number of dwelling units shall be calculated as follows:
 - a. Subtract the square footage of the natural resource area from the total square footage of the property. Property size Natural Resource Area = Remaining Area.
 - b. Multiply the square footage of the natural resource area by 0.5. Natural Resource Area x 0.5 = Additional Area for Development.
 - c. Add the result from Subsections (a) and (b) above. Remaining Area + Additional Area for Development = Total Development Area.

d. Divide the total development area by the minimum lot size in the zoning district for the housing type proposed. If not an even number, this number shall be rounded down to the nearest whole number.

Example: Density Calculation

Zone: R-7

Property size: 90,000 sq. ft.

Natural resource area: 25,000 sq. ft.

Additional area for development: 12,500 sq. ft.


Remaining area: 65,000 sq. ft.

Total development area: 65,000 + 12,500 = 77,500 sq. ft.

- 4. <u>Clustering.</u> The permitted number of lots and associated structures on the site may be clustered as follows:
 - a. Lot sizes, lot dimensions and yards may be reduced by up to 30% in order to cluster housing/development, provided setbacks are not less than three feet, except for zero lot line development authorized under Subsection 17.030(C).
 - b. Platted lots that are completely encumbered by a designated natural resource area (e.g., a Water Resource Area such as a stream or wetland or a slope over 50%) may cluster development further from the resource or in a less impactful location. However, the number of buildable platted lots within the designated natural resource area shall not increase.
- 5. Restricted use of natural resource areas. A tentative subdivision plan or partition approved under Subsection 17.030(A) shall contain the natural resource area in a separate tract that is permanently restricted from future development, consistent with applicable provisions of the CDC. This restriction shall be provided on the final plat and the area shall be preserved by common ownership of the development, in a manner approved by the City Attorney prior to recording; or, if acceptable to the City, the tract may be dedicated to the City.

(Staff comment: Staff recommends adding the following section that would permit cottage housing, which was not considered by the Task Force. Cottage housing will provide additional opportunities for smaller, quality single family homes in West Linn. These houses are typically occupied by young professionals, single parents, the newly single, and empty nesters. Typically they have 1-2 residents. Often these individuals do not want, or cannot afford larger homes and lots, and this type of development enables them to remain in their community. See http://www.mrsc.org/govdocs/s42cottagehousordguide.pdf, "Cottage Housing in Your Community" for additional information. Staff also referenced work by Ross Chapin on "Pocket Neighborhoods", Metro's Innovative Design and Development Codes Toolkit, Metro's Case Study on cottage housing in Wood Village (http://library.oregonmetro.gov/files//wood_village_case_study.pdf) and regulations in various communities including Oregon City, Wood Village, Seattle, Battle Ground, WA, and Kirkland, WA.

Staff proposes allowing them as a permitted use in the R-3-R-10 zones. Staff recommends higher density multifamily in R-2.1 and lower density housing for the R-15-R-40 zones. There are few undeveloped areas in West Linn that are zoned with a density less than R-10.



Cottage housing layout excerpted from Metro's Design and Development Toolkit

- C. **Cottage Housing.** This section allows for the development of smaller units of detached housing to provide variety in housing design and the availability of units for populations that are diverse in age, income, and household composition. Cottage housing developments shall comply with the following requirements:
 - 1. Open space. The development shall provide open space as follows:
 - a. A minimum of 250 square feet of privately owned, contiguous, usable, open space adjacent to each dwelling unit. No dimension of this open space area shall be less than 10 feet.
 - b. The development shall contain a courtyard or usable landscaped area owned in common by the owners of the dwellings (i.e., available for the use of all residents of the development) that contains a minimum of 1,500 square feet or 250 square feet per unit, whichever is greater. This open space shall be contained in a contiguous area with no dimension less than 30 feet. Open space meeting the minimum requirement of this subsection shall not have a slope in excess of 5%.

- c. Up to 25% of the required open space may be utilized through a community building built for the use of the cottage housing residents.
- 2. <u>Site design.</u> Dwelling units shall be located on at least two sides of the courtyard or common area.
- 3. <u>Cottage design.</u> Cottages shall have the following features:
 - a. Window and door trim with a minimum width of 3.5 inches, except for the sill, on all structures.
 - b. Eaves of at least 12 inches on all structures on at least two sides of each building.
 - c. To avoid blank facing walls cottages shall have one of the following on street and courtyard facades:
 - i. Changes in exterior siding material and paint color;
 - ii. Windows, including bay windows; or
 - iii. Building modulation with a depth measuring at least one foot.
- 4. <u>Porches.</u> There shall be a usable covered porch with a minimum of 80 square feet and a minimum dimension of five feet.
- 5. <u>Dwelling size.</u> Dwellings shall not have footprint greater than 1,000 square feet. Two story dwellings shall not exceed 1,200 square feet in size. Floor area shall not include any space with a floor-to-ceiling height of less than six feet.
- 6. <u>Height.</u> Dwellings shall not be more than 28 feet in height. All parts of the roof greater than 18 feet in height shall have a minimum slope of 6:12.
- 7. <u>Lot size and density.</u> The permitted density in cottage housing developments shall not exceed one dwelling unit per 2,500 square feet.
- 8. <u>Lot coverage</u>. Lot coverage shall be calculated for the entire development site and shall not exceed 40 percent.
- 9. Floor area ratio (FAR). The FAR for the underlying zone shall not apply.
- 10. <u>Interior separation.</u> A minimum separation of six feet is required between primary structures. Facades of primary structures that face facades of accessory structures shall be separated by a minimum of three feet. Primary entrances that face each other shall be separated by a minimum of 10 feet.
- 11. <u>Number of units.</u> The development shall include no less than four and no more than 12 dwelling units per courtyard. A development may contain more than one courtyard. An accessory dwelling unit (Chapter 34) may not be added to an existing cottage development.
- 12. <u>Yards.</u> Yards for the exterior perimeter of the project shall be those specified in the underlying zoning district.
- 13. <u>Parking.</u> Parking shall be shared, screened and in accordance with the single family requirements in Chapter 46. It shall not be located in the front yard.
- 14. <u>Pathway.</u> A pedestrian pathway, a minimum of four feet in width, shall connect the public street with all cottages and the shared parking areas with all cottages.
- 15. <u>Covenants</u>. Covenants shall be recorded that establish common areas maintained by the owners and that preclude their conversion to another use.
- 16. <u>Density bonuses.</u> Other density bonuses in the code, including CDC 24.080(D) shall not apply to cottage developments.

- D. Home occupations. (to be moved from Chapter 37)
- E. Manufactured homes. (to be moved from Chapter 36)
- F. Single-family and duplex side yard transitions. (to be moved from Chapter 43)
- G. Additional yard requirements and exceptions. (to be moved from Chapter 38)

(Staff comment: Zero lot line developments allow for greater use of side yards by placing a double side yard on a single side of a property. This requires consideration of window placement and owner access through an easement. Much of the language below is from the City of Portland.)

- **H. Zero lot line development.** A zero lot line development allows houses along common street frontage to be shifted to one side of each lot to provide greater usable yard space on each lot.
 - 1. Side yards.
 - a. The required side yard on one side of the house may be reduced to zero. This does not apply to the side street yard, or to the side yard adjacent to lots that are not part of the zero lot line development.
 - b. The minimum distance between all buildings in the development must be equal to at least twice the side yard required in the applicable zoning district.
 - c. The setbacks established under this section shall appear upon the face of the plat or partition. A deed restriction must be recorded on the deed of each applicable lot to ensure the side yard is maintained.
 - 2. <u>Eaves.</u> The eaves on the side of a house with a reduced side yard may project a maximum of 18 inches over the adjacent property line. An easement for the eave projection must be recorded on the deed for the lot where the projection occurs.
 - 3. <u>Maintenance</u>. An easement between the two property owners to allow for maintenance or repair of the house is required when the eaves or side wall of the house are closer than three feet to the adjacent property line. The easement on the adjacent property must be wide enough to allow four feet between the eaves or side wall and the edge of the easement.
 - 4. <u>Privacy.</u> If the side wall of the house is on the property line, or within three feet of the property line, windows or other openings which allow for visibility into the side yard of the adjacent lot are not allowed. Windows that do not allow visibility into the side yard of the adjacent lot, such as a clerestory window or a translucent window, are allowed.
 - 5. <u>Locating dwellings and windows.</u> The planning for the locations of houses and windows along side yards shall be done at the same time.

Related Provisions:

Chapter 2, Definitions
02.030 SPECIFIC WORDS AND TERMS

<u>Cottage</u>. A cottage is a detached form of single-family housing that is located on a legal lot of record and does not exceed 1,200 square feet in floor area or is a condominium unit at densities generally exceeding the zoning district in which it is located.

<u>Cottage housing development.</u> Four to twelve detached dwelling units sharing a commonly owned courtyard/common area and parking area.

<u>Zero lot line development</u>. A zero lot line development is where houses in a development on a common street frontage are shifted to one side of their lot to provide greater usable yard space on each lot. See Figure 2.

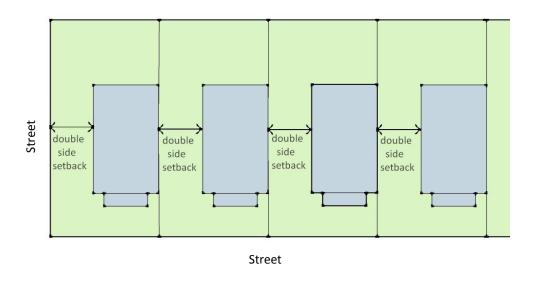


Figure 2: Zero lot line development

Chapter 8, Single-Family Residential Detached, R-40 08.050 USES AND DEVELOPMENT PERMITTED UNDER PRESCRIBED CONDITIONS

The following uses are allowed in this zone under prescribed conditions.

- 1. Home occupations, subject to the provisions of Chapter 37 CDC.
- 2. Sign, subject to the provisions of Chapter 52 CDC.
- 3. Temporary use subject to the provisions of Chapter 35 CDC.
- 4. Agricultural or horticultural use; provided, that no retail or wholesale business sales office is maintained on the premises; and provided, that poultry or livestock, other than normal household pets, shall not be permitted within 100 feet of any residence other than a dwelling on the same lot, nor on a lot less than one acre or which has less than 20,000 feet per head of livestock.
- 5. Single-family attached residential units, duplex residential units, and multiple-family residential units that are part of a PUD and subject to the provisions of Chapter 24.

Chapter 9, Single-Family Residential Detached, R-20
09.050 USES AND DEVELOPMENT PERMITTED UNDER PRESCRIBED CONDITIONS

The following uses are allowed in this zone under prescribed conditions.

- 1. Home occupations, subject to the provisions of Chapter 37 CDC.
- 2. Sign, subject to the provisions of Chapter 52 CDC.
- 3. Temporary use, subject to the provisions of Chapter 35 CDC.
- 4. Agricultural or horticultural use; provided, that no retail or wholesale business sales office is maintained on the premises; and provided, that poultry or livestock, other than normal household pets, shall not be permitted within 100 feet of any residence other than a dwelling on the same lot, nor on a lot less than one acre, or which has less than 20,000 feet per head of livestock.
- 5. Manufactured home, subject to the provisions of CDC 36.020, Manufactured Homes Standards.
- 6. Wireless communication facilities, subject to the provisions of Chapter 57 CDC.
- 7. Single-family attached residential units, duplex residential units, and multiple-family residential units that are part of a PUD and subject to the provisions of Chapter 24.

Chapter 10, Single-Family Residential Detached, R-15

10.050 USES AND DEVELOPMENT PERMITTED UNDER PRESCRIBED CONDITIONS

The following uses are allowed in this zone under prescribed conditions.

- 1. Home occupations, subject to the provisions of Chapter 37 CDC.
- 2. Sign, subject to the provisions of Chapter 52 CDC.
- 3. Temporary use, subject to the provisions of Chapter 35 CDC.
- 4. Agricultural or horticultural use; provided, that no retail or wholesale business sales office is maintained on the premises; and provided, that poultry or livestock, other than normal household pets, shall not be permitted within 100 feet of any residence other than a dwelling on the same lot, nor on a lot of less than one acre, or which has less than 20,000 feet per head of livestock.
- 5. Manufactured home, subject to the provisions of CDC 36.020, Manufactured Homes Standards.
- 6. Wireless communication facilities, subject to the provisions of Chapter 57 CDC.
- 7. Single-family attached residential units, duplex residential units, and multiple-family residential units that are part of a PUD and subject to the provisions of Chapter 24.

Chapter 11, Single-Family Residential Detached, R-10

11.050 USES AND DEVELOPMENT PERMITTED UNDER PRESCRIBED CONDITIONS

The following uses are allowed in this zone under prescribed conditions.

- 1. Home occupations, subject to the provisions of Chapter 37 CDC.
- 2. Sign, subject to the provisions of Chapter 52 CDC.
- 3. Temporary uses, subject to the provisions of Chapter 35 CDC.
- 4. Water-dependent uses, subject to the provisions of Chapters 28 and 34 CDC.
- 5. Agricultural or horticultural use; provided, that no retail or wholesale business sales office is maintained on the premises; and provided, that poultry or livestock, other than normal household pets, shall not be permitted within 100 feet of any residence other than a dwelling on the same lot, nor on a lot of less than one acre or which has less than 20,000 feet per head of livestock.
- 6. Manufactured homes subject to the provision of CDC 36.020, Manufactured Home Standards.
- 7. Wireless communication facilities, subject to the provisions of Chapter 57 CDC.
- 8. Cottage housing, subject to the provisions of Chapter 17.030.

9. Single-family attached residential units, duplex residential units, and multiple-family residential units that are part of a PUD and subject to the provisions of Chapter 24.

Chapter 12, Single-Family Residential Detached and Attached, R-7 12.050 USES AND DEVELOPMENT PERMITTED UNDER PRESCRIBED CONDITIONS

The following uses are allowed in this zone under prescribed conditions.

- 1. Home occupations, subject to the provisions of Chapter 37 CDC.
- 2. Signs, subject to the provisions of Chapter 52 CDC.
- 3. Temporary uses, subject to the provisions of Chapter 35 CDC.
- 4. Water-dependent uses, subject to the provisions of Chapters 28 and 34 CDC.
- 5. Agricultural or horticultural use; provided, that no retail or wholesale business sales office is maintained on the premises; and provided, that poultry or livestock, other than normal household pets, shall not be permitted within 100 feet of any residence other than a dwelling on the same lot, nor on a lot of less than one acre, or which has less than 20,000 feet per head of livestock.
- 6. Manufactured home subject to the provisions of CDC 36.020, Manufactured Homes Standards.
- 7. Wireless communication facilities, subject to the provisions of Chapter 57 CDC.
- 8. Cottage housing, subject to the provisions of CDC 17.030.
- 9. Duplex residential units, and multiple-family residential units that are part of a PUD and subject to the provisions of Chapter 24.

Chapter 13, Single-Family Residential Detached and Attached/Duplex, R-5 13.050 USES AND DEVELOPMENT PERMITTED UNDER PRESCRIBED CONDITIONS

The following uses are allowed in this zone under prescribed conditions.

- 1. Manufactured home park, subject to the provisions of Chapters 36 and 55 CDC.
- 2. Home occupations, subject to the provisions of Chapter 37 CDC.
- 3. Sign, subject to the provisions of Chapter 52 CDC.
- 4. Temporary uses, subject to the provisions of Chapter 35 CDC.
- 5. Water-dependent uses, subject to the provisions of Chapters 28 and 34 CDC.
- 6. Manufactured homes subject to the provisions of CDC 36.020.
- 7. Agricultural or horticultural use; provided, that no retail or wholesale business sales office is maintained on the premises; and provided, that poultry or livestock, other than normal household pets, shall not be permitted within 100 feet of any residence other than a dwelling on the same lot, nor on a lot of less than one acre, or which has less than 20,000 feet per head of livestock.
- 8. Wireless communication facilities, subject to the provisions of Chapter 57 CDC.
- 9. Cottage housing, subject to the provisions of CDC 17.030.
- 10. Multiple-family residential units that are part of a PUD and subject to the provisions of Chapter 24.

Chapter 14, Single-Family Residential Attached and Detached/Duplex, R-4.5 14.050 USES AND DEVELOPMENT PERMITTED UNDER PRESCRIBED CONDITIONS

The following uses are allowed in this zone under prescribed conditions.

- 1. Manufactured home park, subject to the provisions of Chapters 36 and 55 CDC.
- 2. Home occupations, subject to the provisions of Chapter 37 CDC.

- 3. Signs, subject to the provisions of Chapter 52 CDC.
- 4. Temporary uses, subject to the provisions of Chapter 35 CDC.
- 5. Water-dependent uses, subject to the provisions of Chapters 28 and 34 CDC.
- 6. Wireless communication facilities, subject to the provisions of Chapter 57 CDC.
- 7. Cottage housing, subject to the provisions of CDC 17.030.
- 8. Multiple-family residential units that are part of a PUD and subject to the provisions of Chapter 24.

Chapter 15, Single-Family and Multiple-Family Residential, R-3 15.030 PERMITTED USES

The following uses are uses permitted outright in this zoning district:

- 1. Single-family detached residential units.
- 2. Duplex residential unit.
- 3. Multiple-family residential unit.
- 4. Single-family attached residential units.
- 5. Group residential units.
- 6. Community recreation.
- 7. Family day care.
- 8. Residential home.
- 9. Utilities, minor.
- 10. Manufactured housing.
- 11. Transportation facilities (Type I).
- 12. Cottage housing, subject to the provisions of CDC 17.030.

Chapter 18, Neighborhood Commercial

18.070 DIMENSIONAL REQUIREMENTS, USES PERMITTED OUTRIGHT AND USES PERMITTED UNDER PRESCRIBED CONDITIONS

Except as may be otherwise provided by the provisions of this code, the following are the requirements for uses within this zone:

•••

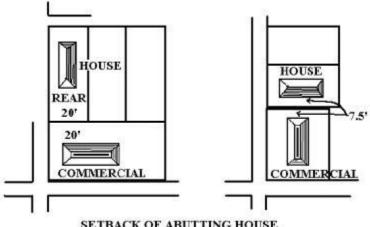
5. The maximum lot coverage shall be 50 percent; however, the above requirements in this section may be modified for developments under the planned unit development provisions of Chapter <u>24</u> CDC.

Chapter 19, General Commercial

19.070 DIMENSIONAL REQUIREMENTS, USES PERMITTED OUTRIGHT AND USES PERMITTED UNDER PRESCRIBED CONDITIONS

- A. Except as may be otherwise provided by the provisions of this code, the following are the requirements for uses within this zone:
- A1. The minimum front lot line length or the minimum lot width at the front lot line shall be 35 feet.
- **<u>B2</u>**. The average minimum lot width shall be 50 feet.
- <u>C3.</u> The average minimum lot depth shall not be less than 90 feet.
- <u>**D4.**</u> Where the use abuts a residential district, the setback distance of the residential zone shall apply. For example, when the rear of a residential property abuts the side of a commercial property, the residential 20-

foot setback shall apply to the commercial property. When the side of a residential property abuts the rear of a commercial property, the residential five- to seven-and-one-half-foot setback shall apply to the commercial property. In addition, a buffer of up to 50 feet may be required.



SETBACK OF ABUTTING HOUSE DICTATES COMMERCIAL SETBACK


- **<u>E5.</u>** The maximum lot coverage shall be 50 percent.
- <u>F6-</u> The maximum building height shall be two and one-half stories or 35 feet for any structure located within 50 feet of a low or medium density residential zone, and three and one-half stories or 45 feet for any structure located 50 feet or more from a low or medium density residential zone.
- <u>G7.</u> For lot lines that abut an arterial, there shall be no minimum yard dimensions or minimum building setback area, and the maximum building setback shall be 20 feet. The front setback area between the street and the building line shall consist of landscaping or a combination of non-vehicular hardscape areas (covered with impervious surfaces) and landscaped areas, with at least 25 percent of the front setback area consisting of landscaped areas. If there are not street trees within the public right-of-way, the front setback area shall include such trees per the requirements of the City Arborist.
- B. The requirements of subsections (A)(1) through (5) of this section may be modified for developments under the planned unit development provisions of Chapter 24 CDC.

Chapter 21, Office Business Center

21.070 DIMENSIONAL REQUIREMENTS, USES PERMITTED OUTRIGHT AND USES PERMITTED UNDER PRESCRIBED CONDITIONS

- A.— Except as may be otherwise provided by the provisions of this code, the following are requirements for uses within this zone:
- A1. The minimum front lot line length or the minimum lot width at the front lot line shall be 35 feet.
- **B2.** The average minimum lot width shall be 35 feet.
- C3. The average minimum lot depth shall not be less than 90 feet.
- <u>**D4.**</u> The minimum yard dimensions or minimum building setback area from the lot line shall be:
 - <u>1a.</u> For an interior side yard, seven and one-half feet.
 - <u>**2**</u>b. For a side yard abutting a street, 15 feet.
 - **3**c. For a rear yard, 25 feet; however, where the use abuts a residential district, the setback distance of the residential zone shall apply and, in addition, a buffer of up to 50 feet may be required.

E5. For lot lines that abut an arterial, there shall be no minimum yard dimensions or minimum building setback area, and the maximum building setback shall be 20 feet. The front setback area between the street and the building line shall consist of landscaping or a combination of non-vehicular hardscape areas (covered with impervious surfaces) and landscaped areas, with at least 25 percent of the front setback area consisting of landscaped areas. If there are not street trees within the public right-of-way, the front setback area shall include such trees per the requirements of the City Arborist.



- <u>**F**6.</u> The maximum lot coverage shall be 50 percent.
- <u>G7</u>. The maximum building height shall be two and one-half stories or 35 feet for any structure located within 50 feet of a low or medium density residential zone and three and one-half stories or 45 feet for any structure located 50 feet or more from a low or medium density residential area.
- B. The requirements of subsections (A)(1) through (5) of this section may be modified for developments under the planned unit development provisions of Chapter 24 CDC.

Chapter 22, Campus Industrial

22.080 DEVELOPMENT STANDARDS

All development within this district is subject to the review procedures and application requirements under Chapter <u>55</u> CDC. In addition, the following specific standards, requirements, and objectives shall apply to all development in this district:

...

H. The requirements of subsections A through G of this section may be modified for developments under the planned unit development provisions of Chapter 24 CDC.

Chapter 23, General Industrial

23.070 DIMENSIONAL REQUIREMENTS, USES PERMITTED OUTRIGHT AND USES PERMITTED UNDER PRESCRIBED CONDITIONS

- A. Except as may be otherwise provided by the provisions of this code, the following are requirements for uses within this zone:
- A1. The minimum front lot line length of the minimum lot width at the front lot line shall be 50 feet.
- **B2.** The average minimum lot width shall be 50 feet.

- **C3.** The average minimum lot depth shall not be less than 90 feet.
- <u>**D**4.</u> Where the use abuts a residential district, the setback distance of the residential zone shall apply, and, in addition, a buffer of up to 50 feet may be required.
- **<u>E5.</u>** The maximum lot coverage shall be 50 percent.
- <u>F6-</u> The maximum building height shall be two and one-half stories or 35 feet for any structure located within 100 feet of a residential zone and three and one-half stories or 45 feet for any structure located 100 feet or more from a residential zone.
- B. The requirements of subsections (A)(1) through (5) of this section may be modified for developments under the planned unit development provisions of Chapter 24 CDC.

Chapter 28

28.110 APPROVAL CRITERIA

...

- H. Partitions, subdivisions and incentives.
- 1. When partitioning a property into parcels, an applicant shall verify the boundaries of the HCA on the property.
- 2. Applicant shall partition or subdivide the site so that all parcels have a buildable site or envelope available for home construction located on non-HCA land or areas designated "Habitat and Impact Areas Not Designated as HCAs" per the HCA Map.
- Development of HCA-dominated lands shall be undertaken as a last resort. The applicant may develop
 using the provisions in CDC 17.030, Cluster Development, or Chapter 24, Planned Residential
 Development. A planned unit development (PUD) of Chapter 24 CDC may be required.
- 4. Incentives are available to encourage provision of public access to, and/or along, the river. By these means, planned unit developments shall be able to satisfy the shared outdoor recreation area requirements of CDC 55.100(F). Specifically, for every square foot of riverfront path, the applicant will receive credit for two square feet in calculating the required shared outdoor recreation area square footage. Applicants shall also be eligible for a density bonus under CDC 24.150(B). To be eligible to receive either of these incentives, applicants shall:
- a. Provide a minimum 20-foot-wide all-weather public access path along the project's entire river frontage (reduced dimensions would only be permitted in response to physical site constraints such as rock outcroppings, significant trees, etc.); and
- b. Provide a minimum 10-foot-wide all-weather public access path from an existing public right-of-way to that riverfront path or connect the riverfront path to an existing riverfront path on an adjoining property that accesses a public right-of-way;
- c. Fencing may be required near steep dropoffs or grade changes.

Chapter 34, Accessory Structures, Accessory Dwelling Units, and Accessory Uses 34.030 ACCESSORY DWELLING UNITS (ADUs)

A. An accessory dwelling unit (ADU) may be allowed in conjunction with an existing primary single-family dwelling, except cottage housing subject to CDC 17.030, by conversion of existing space inside the primary dwelling; by means of an addition to an existing dwelling; by means of an addition as an accessory structure; or

by converting or adding to an existing accessory structure, such as a garage, on the same lot with an existing primary dwelling, when the following conditions are met:

Chapter 55, Design Review

..

F. <u>Shared outdoor recreation areas.</u> This section only applies to multi-family projects and projects with 10 or more duplexes or single-family attached dwellings on lots under 4,000 square feet. In those cases, shared outdoor recreation areas are calculated on the duplexes or single-family attached dwellings only. It also applies to qualifying PUD under the provisions of CDC 24.17070(B).

Chapter 59, Willamette Mixed Use Transitional Zone 59.050 USES AND DEVELOPMENT PERMITTED UNDER PRESCRIBED CONDITIONS

The following uses are allowed in this zone under prescribed conditions:

- 1. Signs, subject to the following provisions:
 - a. <u>Wall signs</u>. Shall not exceed 10 percent of the square footage of the front elevation. The calculation of allowable signage is explained in CDC <u>52.300</u>. The sign(s) shall be proportionate to buildings and signs on adjacent buildings. The 10 percent shall be broken up into multiple signs. The sign(s) shall be mounted or painted on the second floor, on the valance of the awning, on the windows at pedestrian level, or on four-by-four awning posts.
 - b. <u>Ground-mounted signs</u>. One ground-mounted sign is permitted in the front yard with a maximum size of 16 square feet, a maximum height of four feet, and a minimum setback of five feet from the right-of-way.
 - c. No signs shall be the internally lit "can" type. No backlit signs are permitted. Illumination by spotlight is permitted for either sign type. Neon signs are permitted only inside the windows. No flashing signs are allowed. By temporary sign permit only, neon colored lettering or designs painted on windows or on paper or banners in the windows are allowed, but discouraged. Small signs or plaques that describe the building in a historical sense are exempt from the allowable square footage restrictions. Signs cannot project from the building face.
 - d. <u>Temporary signs</u>. Temporary sandwich board signs are permitted without the temporal restrictions of Chapter <u>52</u> CDC.
 - e. <u>All other provisions of Chapter 52 CDC</u>. Signs are applicable unless they conflict with the provisions of this chapter.
- 2. Temporary use, subject to the provisions of Chapter 35 CDC.
- 3. Home occupations, subject to the provisions of Chapter 37 CDC.
- 4. Single-family attached residential units, duplex residential units, and multiple-family residential units that are part of a PUD and subject to the provisions of Chapter 24 CDC.