

Agenda Report

Date: July 7, 2014

To: John Kovash, Mayor

Members, West Linn City Council

From: Megan Thornton, Assistant City Attorney

Through: Chris Jordan, City Manager C.J.

Subject: Right of Way Designation

Purpose

The City owns a piece of property that is being utilized as right of way ("ROW"), but the property is not designated as ROW in the real property records. This ordinance would change the designation of Tract C to ROW.

Question(s) for Council:

Does the Council wish to designate Tract C as right of way?

Public Hearing Required:

None required.

Background & Discussion:

Tract C is part of the Teresa's Vineyard Plat ("Plat"). The City executed a statutory bargain and sale deed that was recorded with the Plat on January 12, 2012. The Plat states that Tract C will be used for public pedestrian access, local access, emergency vehicle access, and public lines. Tract C is subject to a private easement for utilities.

Although Tract C is not labeled as ROW, it operates as such. The City maintains the road, and as mentioned previously, it provides public access for transportation purposes and for utilities. Recording Ordinance 1627 will make it clear show that Tract C is ROW.

Budget Impact:

None. The City already owns Tract C and is responsible for maintenance.

Council Options:

- 1. Move to approve First Reading and set the matter for Second Reading.
- 2. Move to approve First Reading, and if unanimous, move to approve Second Reading and adopt the ordinance.
- 3. Postpone consideration of the proposed ordinance.

Staff Recommendation:

Staff recommends adoption of "An Ordinance Designating City Owned Property on the Teresa's Vineyard Plat As Right Of Way."

Potential Motion:

Council: Move to approve First Reading of "An Ordinance Designating City Owned Property on the Teresa's Vineyard Plat As Right Of Way," and set the matter for Second Reading.

If the motion passes unanimously, the Council may: Move to approve Second Reading for "An Ordinance Designating City Owned Property on the Teresa's Vineyard Plat As Right Of Way," and adopt the ordinance.

Attachments:

- 1. Ordinance 1627
- 2. Teresa's Vineyard Plat

After Recording, please return to:

City of West Linn Attn: City Recorder 22500 Salamo Rd West Linn, OR 97068

Space above this line for use of County Recorder's Office

ORDINANCE NO. 1627

AN ORDINANCE DESIGNATING CITY OWNED PROPERTY ON THE TERESA'S VINEYARD PLAT NO. 4339 AS RIGHT OF WAY

WHEREAS, the City became the owner of Tract C by way of a statutory bargain and sale deed on January 12, 2012;

WHEREAS, Tract C is used for public pedestrian access, local access for vehicles, emergency vehicle access, and public utility lines;

WHEREAS, the City maintains Tract C;

WHEREAS, the plat restrictions do not limit the City's property rights in Tract C, but instead guarantee that certain access rights will be available to properties adjacent to Tract C; and

WHEREAS, designating Tract C as right of way will make the purpose of Tract C transparent to the public.

NOW, THEREFORE, THE CITY OF WEST LINN ORDAINS AS FOLLOWS:

SECTION 1. Designation of Right of Way. Tract C, as depicted on Teresa's Vineyard Plat No. 4339, which is attached and incorporated by this reference, is designated as right of way.

SECTION 2. Severability. The sections, subsections, paragraphs and clauses of this ordinance are severable. The invalidity of one section, subsection, paragraph, or clause shall not affect the validity of the remaining sections, subsections, paragraphs and clauses.

SECTION 3. Effective Date. This ordinance shall take effect on the 30th day after its passage.

The foregoing ordinance was first read by i	itie offiy in accordance wit	ii Chapter viii,
Section 2(C) of the City Charter on the	day of	, 2014,
and duly PASSED and ADOPTED this		, 2014.
,	,	_
	JOHN KOVASH, MAYOR	
	,	
KATHY MOLLUSKY, CITY RECORDER		
,, ,		
APPROVED AS TO FORM:		
7.11.11.0 1.25 7.3 1.0 1.01.11.1.		
CITY ATTORNEY		

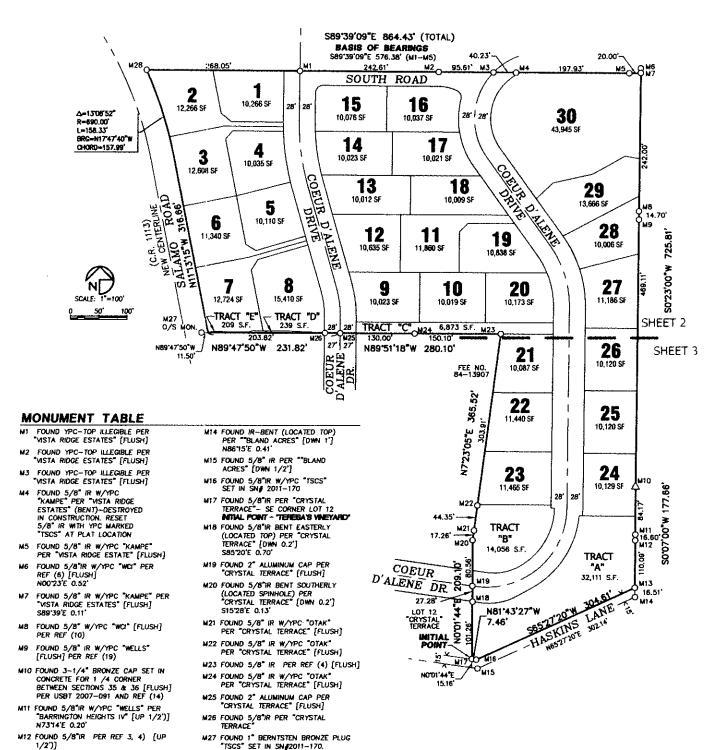
Ord. 1627 Page **1** of **2**

TERESA'S VINEYARD

BEING A REPLAT OF A PORTION OF LOTS 15 AND 16. BLAND ACRES. PLAT NO. 304, LOCATED IN THE NE 1/4 AND THE SE 1/4 SEC. 35, T2S, R1E, W.M.

CITY OF WEST LINN, CLACKAMAS COUNTY. OREGON

CITY OF WEST LINN FILE NO. SUB-07-02/NDW-07-02/VAR-07-01 SURVEYED: DECEMBER, 2011



M28 FOUND 1" BERNTSTEN BRONZE PLUG

M13 FOUND 5/8"IR W/YPC "TSCS" SET IN SN# 2011-170

BOOK 142 PAGE 021 RECORDED AS DOCUMENT No. 2012 - 1405

SHEET INDEX

PLAT NO. 4339

SHEET 1 - OVERALL PLAN, SHEET INDEX, LEGEND, NOTES & PLAT RESTRICTIONS AND MONUMENT TABLE

SHEET 2 - NORTH HALF OF SITE SHEET 3 - SOUTH HALF OF SITE

SHEET 4 - APPROVALS, SURVEYOR'S CERTIFICATE, DECLARATION & ACKNOWLEDGMENTS

NARRATIVE

THE PURPOSE OF THIS SURVEY IS TO SUBDIVIDE THAT TRACT OF LAND DESCRIBED IN DEED DOCUMENTS 95-14166 AND 2011-047083 AS SHOWN IN S.N. 2011-170, CLACKAMAS COUNTY SURVEY RECORDS. BEARINGS ARE BASED ON HOLDING SOUTH 89'39'09" EAST BETWEEN FOUND MONUMENTS MI AND MS AS DESCRIBED IN S.N. 2011-170.

NOTES AND PLAT RESTRICTIONS

- 1. BASIS OF BEARINGS AND BOUNDARY DETERMINATION ARE PER SN#2011-170, CLACKAMAS COUNTY SURVEY RECORDS.
 2. THIS PLAT IS SUBJECT TO THE CONDITIONS OF APPROVAL AS LISTED IN THE WEST LINN FINAL LAND USE DECISION NOTICE.

- 1. BASIS OF BEARINGS AND BOUNDARY DETERMINATION ARE PER SNA2011-170, CLACKAMAS COUNTY SURVEY RECORDS.
 2. THIS PLAT IS SUBJECT TO THE CONDITIONS OF APPROVAL AS USTED IN THE WEST LINN FINAL LAND USE DECISION NOTICE.
 3. LOTS 1-29 ARE SUBJECT TO THE DECARATION OF COVENANTS, CONDITIONS AND RESTRICTIONS OF "TERESA'S VINEYARD" RECORDED UNDER DOCUMENT NO. 2012-00141U

 4. THERE IS AN B-FOOT PUBLIC UTILITY CASEMENT ON THE FRONT OF ALL LOTS AND TRACTS "A." "B" AND "C" AND ON THE STREET SIDES OF CORNER LOTS AS SHOWN HEREON.
 5. TRACTS "A" AND "B" ARE TRACTS FOR THE PURPOSE OF OPPO SPACE AND STORM WHETE FACULTES SUBJECT TO A PUBLIC STORM AND A CONTROL OF THE VERY OF THE WETAHOUT OF THE CONTROL OF THE WETAHOUT OF THE WETAHO

- VINEYARD HOMEDWHERS ASSOCIATION FOR THE PURPOSE OF CONVEYING RETAINING WALL DRAINAGE TO A PUBLIC STORM DRAINAGE SYSTEM.

 19. LOTS 6 AND 7 ARE SUBJECT TO A RECIPIEDAL DRIVEWAY ACCESS EASEMENT AS SHOWN HEREON AND DESCRIBED IN THE DECLARATION OF COVENANTS, CONDITIONS AND RESTRICTIONS REFERENCED PER NOTITE \$3.

 20. LOTS 10 AND 20 ARE SUBJECT TO AN B-FOOT PUBLIC UTILITY EASEMENT AS SHOWN HEREON.

 21. LOT 12 IS SUBJECT TO A 10-FOOT PRIVATE SANITARY SEWER AND STORM DRAINAGE EASEMENT AS SHOWN HEREON FOR THE BENEFIT OF LOT 11. MAINTENANCE OF THE SANITARY AND STORM WINES IS THE RESPONSIBILITY OF THE OWNER OF LOT 11. THAT PORTION OF THE GROUND SURFACE OF LOT 12 SUBJECT TO THE EASEMENT SHALL BE MAINTAINED BY THE OWNER OF LOT 11. THAT PORTION OF THE GROUND SURFACE OF LOT 12 SUBJECT TO AN B-FOOT PUBLIC UTILITY EASEMENT AS SHOWN HEREON.

 23. LOTS 21 AND 22 ARE SUBJECT TO AN B-FOOT PUBLIC UTILITY EASEMENT AS SHOWN HEREON.

 24. LOTS 22 AND 23 ARE SUBJECT TO A 20-FOOT ACCESS EASEMENT AND JOINT MAINTENANCE AGREEMENT PER INSTRUMENT NO. 20.2 MILL SECRIFICATION OF THE ADDITION OF THE ADDITIO

LEGEND

- SET 5/8"X 30" IRON ROD WITH YELLOW PLASTIC CAP MARKED "TSCS" - SET NOVEMBER & DECEMBER, 2011
 - SET 5/8"X 30" IRON ROD WITH 1-1/2" ALUMINUM CAP MARKED "TSCS" FLUSH IN PAVEMENT
- SET 5/8"X 30" IRON ROD WITH 1-1/2" ALUMINUM CAP
 - MARKED "TSCS" IN MONUMENT BOX - FOUND MONUMENT AS NOTED
- FOUND QUARTER CORNER 3-1/4" BRONZE CAP
- IRON ROD
- IRON PIPE
- IRON BAR YELLOW PLASTIC CAP
- ORANGE PLASTIC CAP - CLACKAMAS COUNTY SURVEY RECORD
- EASEMENT
- PUBLIC UTILITY EASEMENT
- THE SAUNDERS COMPANY SURVEY

01/11/12 REGISTERED PROFESSIONAL LAND SURVEYOR Tracky & Roules OREGON JULY 16 1987 THEODORE G. LAMBERT 2294 RENEWS: 12-31-2012

The Saunders Company Inc.

SURVEY DIVISION 901 N. BRUTSCHER ST., SUITE#201 NEWBERG, OREGON 97132
TEL: 503-537-9347 FAX: 503-554-9107
WAW.THE.SAUNDERSCOMPANY.NET

SHEET 1 OF 4 JOB NO. 9130

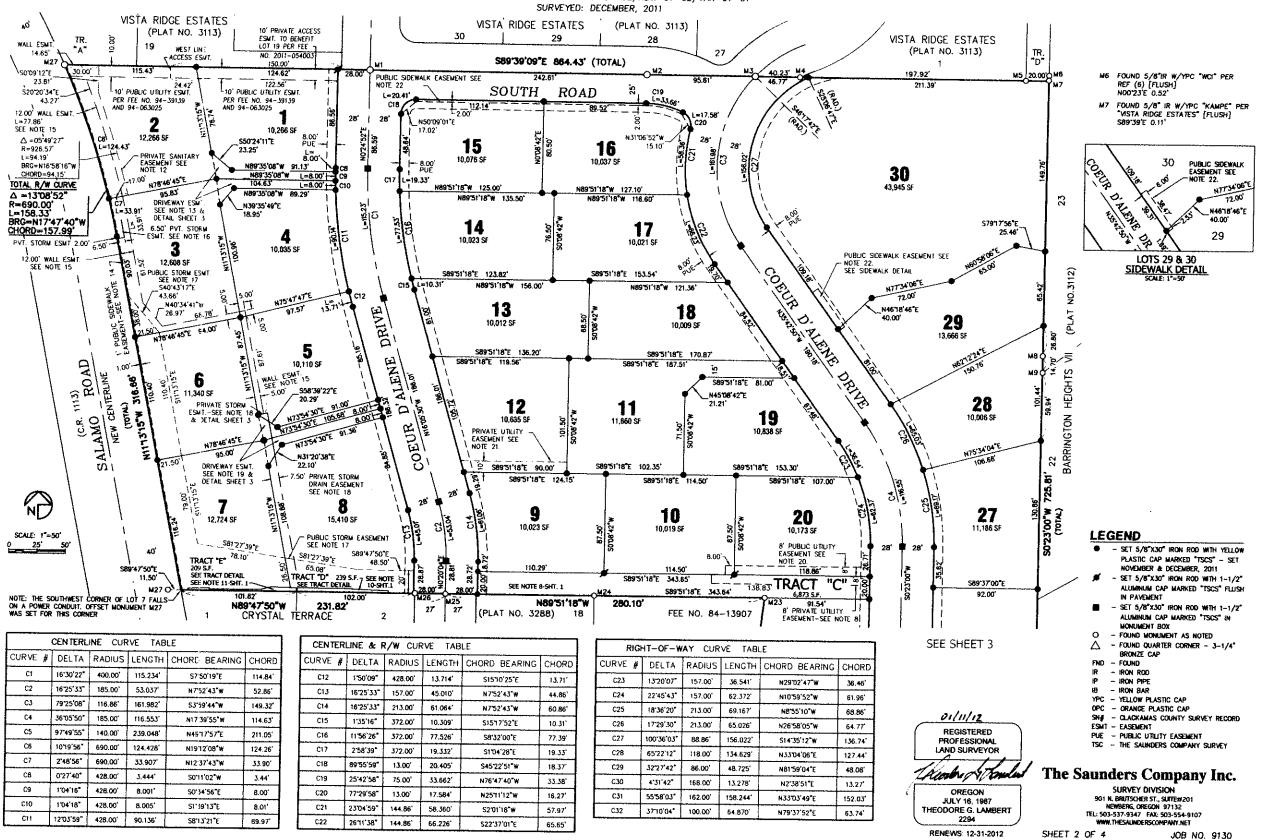
TERESA'S VINEYARD

BEING A REPLAT OF A PORTION OF LOTS 15 AND 16, BLAND ACRES. PLAT NO. 304, LOCATED IN THE NE 1/4 AND THE SE 1/4 SEC. 35, T2S, R1E, W.M.

CITY OF WEST LINN FILE NO. SUB-07-02/NDW-07-02/VAR-07-01

CITY OF WEST LINN, CLACKAMAS COUNTY, OREGON

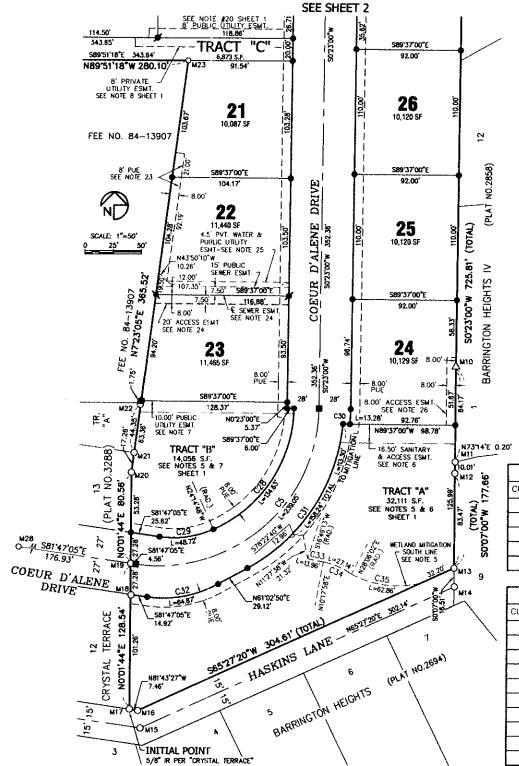
BOOK 42 PAGE O21 RECORDED AS DOCUMENT No. 2012-1405 PLAT NO. 4339

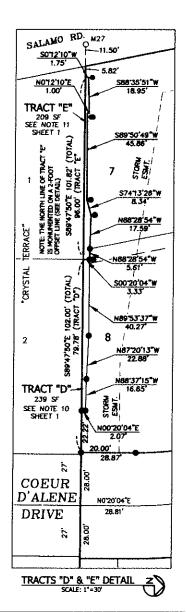


TERESA'S VINEYARD

BEING A REPLAT OF A PORTION OF LOTS 15 AND 16, BLAND ACRES, PLAT NO. 304, LOCATED IN THE NE 1/4 AND THE SE 1/4 SEC. 35, T2S, R1E, W.M. CITY OF WEST LINN, CLACKAMAS COUNTY, OREGON

CITY OF WEST LINN FILE NO. SUB-07-02/NDW-07-02/VAR-07-01 SURVEYED: DECEMBER, 2011





	CENTERLINE CURVE TABLE				
CURVE #	DELTA	RADIUS	LENGTH	CHORD BEARING	CHORD
C1	16:30:22	400.00	115.234	S7"50"19"E	114.84
C2	16 25 33	185.00	53.037	N7"52"43"₩	52.86
C3	79"25"08"	116.86'	161.982	\$3*59'44"W	149.32
C4	36705'50"	185.00'	116.553	N17'39'55"W	114.63
C5	97"49"55"	140.00	239.048	N49"17"57"E	211.05

RIG	HT-OF-W	AY CUR	VE TABL	.É	
CURVE #	DELTA	RADIUS	LENGTH	CHORD BEARING	CHORD
C23	13'20'07"	157.00'	36.541	N29°02'47"W	36.46
C24	22'45'43"	157.00'	62.372	N10"59"52"W	61.96'
C25	18'36'20"	213.00	69.167	N8"55"10"W	68.86
C26	17"29"30"	213.00	65.026	N26"56"05"W	64.77
C27	100'36'03"	68.86	156.022'	S14'35'12"W	136.74
C28	65"22"12"	118.00	134.529	N33'04'06"E	127.44
C29	32"27"42"	86.00	48.725'	NB1"59"04"E	48.08
C30	4'31'42"	168.00	13.278	N2"38"51"E	13.27
C31	55*58'03"	162.00	158.244	N33'03'49"E	152.03
C32	37'10'04"	100.00	64.870	N79"37"52"E	63.74

BOOK 142 PAGE 021

RECORDED AS DOCUMENT No. 2012 -1405

PLAT NO. 4339

SALAMO RD.

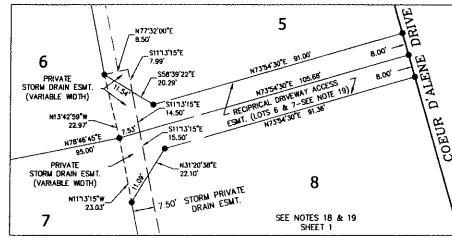
501210°W

11.50

N01210"E

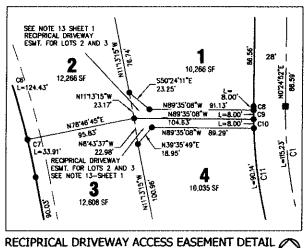
__S88'35'51"W __20.95"

_NO12'10"E

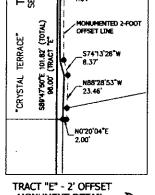


RECIPRICAL DRIVEWAY ACCESS & PRIVATE STORM DRAIN EASEMENT DETAIL

SCALE: 1"=20"



WETLAND MITIGATION CURVE TABLE						
CURVE	#	DELTA	RADIUS	LENGTH	CHORD BEARING	CHORD
C33		9*26*33*	84.58	13.956	S77"54'03"E	13.94
C34		25'05'07"	61.98*	27.136	N67'09'28"W	26.92"
C35		41"30"23"	86.77	62.855	S82*39'09"E	61.49



TRACT "E" - 2' OFFSET MONUMENT DETAIL	z
SCALE: 1"=30"	\subset

LEGEND

- SET 5/8"X 30" IRON ROD WITH YELLOW PLASTIC CAP
- MARKED "TSCS" SET NOVEMBER & DECEMBER, 2011 - SET 5/8"X 30" IRON ROD WITH 1-1/2" ALLIMINUM CAP
- MARKED "TSCS" FLUSH IN PAVEMENT

 SET 5/8"X 30" IRON ROD WITH 1-1/2" ALBIMINI
- SET 5/8"X 30" IRON ROD WITH 1-1/2" ALUMINUM CAP MARKED "TSCS" IN MONUMENT BOX - FOUND MONUMENT AS NOTED
- FOUND QUARTER CORNER 3-1/4" BRONZE CAP
- FNO FOUND
- R → IRON ROD
- IP IRON PIPE
- B -- IRON BAR IPC -- YELLOW PLASTIC CAP
- ORANGE PLASTIC CAP
- SN# CLACKAMAS COUNTY SURVEY RECORD
 FSMT FASEMENT
- PUE PUBLIC UTILITY EASEMENT
- S THE SAUNDERS COMPANY SURVEY

REGISTERED PROFESSIONAL LAND SURVEYOR OREGON JULY 18, 1987

01/11/12

JULY 18, 1987 THEODORE G. LAMBERT 2294

RENEWS: 12-31-2012

The Saunders Company Inc.

SURVEY DIVISION
901 N. BRUTSCHER ST., SURTE#201
NEWBERG, OREGON 97132
TEL: 503-537-9347 EAX: 503-554-9107
WWW.THESAUNDERSCOMPANY.MET

SHEET 3 OF 4

JOB NO. 9130

DECLARATION:

COUNTY OF CLACKAMAS

Retain hales
NOTARY PUBLIC - OREGON

COMMISSION NO. 463282

DECLAMATION:

KNOW ALL MEN BY THESE PRESENTS: THAT TV 29 L.L.C., AN OREGON LIMITED LIABILITY COMPANY, AND JEFFERY D. SMITH AND TERESA D. SMITH, AS TENANTS BY THE ENTRETY, AS OWNERS OF THE LANDS HEREIN DESCRIBED IN THE SURVEYORS CERTIFICATE AND DO HEREBY DECLARE THE ANNEXED MAP OF "TERESA'S VINEYARD" TO BE A TRUE AND ACCURATE PLAT THEREOF AND HAVE CAUSED THE SAME TO BE SURVEYED AND PLATTED INTO LOTS AND TRACTS IN ACCORDANCE MITH THE PROVISIONS OF O.R.S. CHAPTER 92 AND HEREBY DEDICATE ALL RIGHTS—OF—WAY AS SHOWN HEREON TO THE PUBLIC, AND HEREBY GRANT ALL EASEMENTS AS SHOWN OR NOTED ON SAID MAP, THERE ARE ADDITIONAL RESTRICTIONS NOTED ELSEWHERE ON THIS PLAT.

THE DECLARANT MAKES NO CLAIM TO LANDS BEYOND THE PLAT AS MONUMENTED AND DESCRIBED IN THE SURVEYOR'S CERTIFICATE. BY: ONKRIDGE ESTATES DEVELOPMENT CORP., MEMBER OF TV 29, L.L.C. FFERY D. SMITH, PRESIDENT OF DAKRIDGE ESTATES DEVELOPMENT CORP. MANAGER T SMITH COMPANIES, MANAGER MEMBER OF TV 29, LL.C. EFFER D. SMITH, PRESIDENT OF J. T. SMITH COMPANIES SMITH & TERESA D. SMITH, FEE OWNERS INSTRUMENT NO. 85-14166 **ACKNOWLEDGMENTS** STATE OF OREGON COUNTY OF CLACKAMAS THIS DECLARATION WAS ACKNOWLEDGED BEFORE ME ON 2012 BY JEFFERY D. SMITH, PRESIDENT OAKRIDGE ESTATES DEVELOPMENT CORP., AN OREGON CORPORATION, AS MANAGING MEMBER OF TV 29, LLC, AN OREGON LIMITED LABRILITY COMPANY ON BEHALF OF THE COMPANY.

NOTARY PUBLIC OREGON PRINT NAME COMMISSION NO. 463282 MY COMMISSION EXPIRES: 11 Nember 02, 2015 STATE OF CREGON 5.5. COUNTY OF CLACKAMAS THIS DECLARATION WAS ACKNOWLEDGED BEFORE ME ON CARLLAND 11 th 2012 BY JEFFERY D. SMITH, PRESIDENT OF J. T. SMITH COMPANIES (MANAGER OF TV29 LLC NOTARY PUBLIC - OREGON COMMISSION NO. 443282 MY COMMISSION EXPIRES: MOVEMBER 02.2015 STATE OF OREGON

THIS DECLARATION WAS ACKNOWLEDGED BEFORE ME ON JANUARY !! 2012 BY JEFFERY D. SMITH AND TERESA D. SMITH, PERSONALLY AS OWNERS OF THE PROPERTY DESCRIBED IN INSTRUMENT NO. 95-14186.

MY COMMISSION EXPIRES: Marca ber 02 2015

SURVEYOR'S CERTIFICATE:

I, THEODORE G. LAMBERT, HEREBY CERTIFY THAT I HAVE CORRECTLY SURVEYED AND MARKED WITH PROPER MONUMENTS AS NOTED HEREON, ALL BOUNDARY CORNERS REPRESENTED ON THE ACCOMPANYING PLAT OF "TERESA"S MINEYARD", BEING A REPLAT OF A PORTION OF LOTS 15 AND 16, "BLAND ACRES" (PLAT NO. 304) LOCATED IN THE NORTHEAST QUARTER AND SOUTHEAST QUARTER OF SECTION 35, TOWNSHIP 2 SOUTH, RANGE 1 EAST, W.M. AND BEING DESCRIBED AS FOLLOWS:

304) LOCAILD IN THE NORTHEAST QUARTER AND SOUTHEAST QUARTER OF SECTION 35, TOMNSHIP 2 SOUTH, RANGE I EAST, W.M. AND BEING DESCRIBED AS FOLLOWS:

BEGINNING AT THE INITIAL POINT, A 5/8" IRON ROD MARKING THE SOUTHEAST CORNER OF LOT 12, "CRYSTAL TERRACE", PLAT NO. 3288, CLACKAMAS COUNTY PLAT RECORDS; THENCE NORTH DOTO; "44" EAST ALONG THE MOST EASTERLY LINE OF SAID CRYSTAL TERRACE 209.10 FEET TO AN ANGLE POINT; THENCE NORTH DOT23'05" EAST ALONG SAID MOST EASTERLY LINE AND THE EAST LINE OF THE TRACT OF LAND DESCRIBED IN FEE NO. 84-13907. CLACKAMAS COUNTY DEED RECORDS, A DISTANCE OF 365.52 FEET TO THE NORTHEAST CORNER OF SAID TRACT DESCRIBED IN FEE NO. 84-13907; THENCE NORTH 89'31'18" WEST ALONG THE NORTH LINE OF SAID TRACT AND THE NORTHERLY LINE OF SAID "CRYSTAL TERRACE" 280.10 FEET TO THE CENTERLINE TERMINUS OF COEUR D'ALENE DRIVE AS SHOWN ON SAID PLAT; THENCE CONTINUING ALONG THE NORTH LINE OF SAID "CRYSTAL TERRACE" NORTH 89'47'50" WEST 231.82 FEET TO THE EASTERLY RIGHT OF WAY LINE OF SALAMO ROAD AS DESCRIBED IN THE DEDICATION DEED TO CLACKAMAS COUNTY RECORDED AS FEE NO. 2009-067885, SAID COUNTY DEED RECORDS; THENCE NORTH 1173'15" WEST ALONG SAID EASTERLY RIGHT OF WAY LINE 316.86 FEET TO A POINT OF CURVE TO THE LEFT HAVING A RADIUS OF 690.00 FEET: THENCE ALONG SAID CURVE TO THE LEFT HAVING A RADIUS OF 690.00 FEET: THENCE ALONG SAID CURVE TO THE LEFT HAVING A RADIUS OF 690.00 FEET: THENCE ALONG SAID CURVE TO THE LEFT HAVING A RADIUS OF 690.00 FEET: THENCE ALONG SAID CURVE TO THE LEFT HAVING A RADIUS OF 690.00 FEET: THENCE ALONG SAID CURVE TO THE LEFT HAVING A RADIUS OF 690.00 FEET: THENCE ALONG SAID CURVE TO THE LEFT HAVING A RADIUS OF 690.00 FEET: THENCE ALONG SAID CURVE TO THE LEFT HAVING A RADIUS OF 690.00 FEET: THENCE ALONG SAID CURVE TO THE SOUTH LINE OF "BARRINGTON HEIGHTS WI!", PLAT NO 3112, SAID COUNTY PLAT RECORDS; THENCE SOUTH B9'39'09" EAST ALONG THE WEST 15.79 FEET) TO THE SOUTHEAST LINE OF "BARRINGTON HEIGHTS WI!", PLAT NO 3112, SAID COUNTY PLAT RECORDS; THENCE SOUTH B9'39'09" EAST ALONG THE WEST THE F

CONTAINING 11.59 ACRES, MORE OR LESS.

CONSENT AFFIDAVITS:

A SUBDIVISION CONSENT AFFIDANT FROM M & T BANK, A TRUST DEED BENEFICIARY PER INSTRUMENT NO. 2011-00140 AND HAS BEEN RECORDED AS DOCUMENT NO. 2011-047084, CLACKAMAS COUNTY DEED RECORDS.

A SUBDIVISION CONSENT AFFIDAVIT FROM KEY BANK NATIONAL ASSOC., A TRUST DEED BENEFICIARY PER INSTRUMENT NO. 2007-105141, AND HAS BEEN RECORDED AS DOCUMENT NO. 2012-1014 03, CLACKAMAS COUNTY DEED RECORDS.

RELEASE OF EXISTING EASEMENTS:

ALL DOCUMENTS LISTED BELOW REFER TO CLACKAMAS COUNTY DEED RECORDS.

THE EASEMENTS LISTED IN DOCUMENT NOS. 1991-005176, 1991-008345 AND 1992-055742 AND RE-RECORDED AS DOCUMENT NOS. 1994-046028, 1994-039138 AND 1994-063024 HAVE BEEN RELEASED PER DOCUMENT NO. 2012-001406

THE EASEMENT LISTED IN DOCUMENT NO. 83-37829 HAS BEEN RELEASED PER DOCUMENT NO. 2012 - 001407

THE EASEMENTS LISTED IN DOCUMENT NOS. 84-29826, 94-29827, 2004-096720 AND 2004-096721 HAVE BEEN RELEASED PER DOCUMENT NO. 3013-001408

THE 50-FOOT ROAD EASEMENT PORTION LISTED IN DOCUMENT NO. 95-14166 HAS BEEN RELEASED PER DOCUMENT NO. 2012-001409

EASEMENTS PER COVENANTS, CONDITIONS & RESTRICTIONS:

EASEMER 13 PER COVENANTS, CONDITI
SECTION 3.4.1.2 - LOT 2 AND 3 SHARED DRIVEWAY
SECTION 3.4.1.2 - LOT 6 AND 7 SHARED DRIVEWAY
SECTION 3.4.3 - EASEMENTS RESERVED BY DECLARANTS
SECTION 3.4.4 - ADDITIONAL EASEMENT
SECTION 3.4.5 - ASSOCIATION EASEMENT
SECTION 3.4.5 - ASSOCIATION EASEMENT
SECTION 3.4.5 - ASSOCIATION EASEMENT
SECTION 3.4.5 - REFLAINING WALL EASEMENT
SECTION 3.4.6 - EASEMENT TO GOVERNMENT ENTITIES
SECTION 3.4.6 - EASEMENT TO GOVERNMENT ENTITIES
SECTION 3.4.6 - FENCING AND DENTRICATION MONOMENTS
SECTION 3.4.8 - FENCING AND DECORATIVE MASONRY
SECTION 3.4.9 - DRAINAGE LINES
SECTION 3.4.9 - DRAINAGE SEEMENT

PLAT BOOK 14 2 PAGE O2 RECORDED AS DOCUMENT No. 2012 - 1405 PLAT NO. 4339

CITY OF WEST LINN APPROVALS:
APPROVED THIS 12 OF JANUARY . 2012
V-00-
CITY OF WEST LINN PLANNING DIRECTOR
* * * * *
APPROVED THIS 12 OF January . 2012
- Lennis To Wright
CITY OF WEST LINN CITY ENGINEER
CLACKAMAS COUNTY APPROVALS:
APPROVED THIS 12 TO JANUARY, 2012
Carl R. Clister
CLACKAMAS COUNTY SURVEYOR, AND CLACKAMAS COUNTY
BOARD OF COMMISSIONERS DELEGATE PER COUNTY CODE CHAPTER 11.02
• • • •
ALL TAXES, FEES, ASSESSMENTS OR OTHER CHARGES AS PROVIDED BY O.R.S. 92.095 HAVE BEEN PAID THROUGH
APPROVED: 13th JOHNANG., 2012
· ·
CLACKAMAS COUNTY ASSESSOR & TAX COLLECTOR
BY: Bo Blein
DEPUTY
\mathcal{O}
* * * * * * * * * *
STATE OF OREGON
COUNTY OF CLACKAMAS S.S.
DO HEREBY CERTIFY THAT THE ATTACHED DI AT WAS
I DO HEREBY CERTIFY THAT THE ATTACHED PLAT WAS RECEIVED FOR RECORD ON THE DAY OF
AT 3:24 O'CLOCK P.M.
AS PLAT NO. 4339
DOCUMENT NO. 2012-1405
3000 MENT NO. 2312-1103
SHERRY HALL, CLACKAMAS COUNTY CLERK
4
on lina & Jarba
DEPUTY)
1.1.
01/11/12
REGISTERED PROFESSIONAL

The Saunders Company Inc.

SURVEY DIVISION 901 N. BRUTSCHER ST., SUITE#201 NEWBERG, OREGON 97132 TEL: 503-537-9347 FAX: 503-554-9107 WWW.THESAUNDERSCOMPANY NET

RENEWS: 12-31-2012

LAND SURVEYOR

Theatre Vanla

OPEGON

JULY 16, 1987

THEODORE G. LAMBERT

2294

SHEET 4 OF 4

JOB NO. 9130